North Thames Estuary and Marshes Vascular Plant Survey 2024

Including Enovert landfill, Ashfields complex, Low Street Pit area and Linford Wood grasslands.

November 2024

Natural England Commissioned Report NECR601



About Natural England

Natural England is here to secure a healthy natural environment for people to enjoy, where wildlife is protected, and England's traditional landscapes are safeguarded for future generations.

Further Information

This report can be downloaded from the <u>Natural England Access to Evidence Catalogue</u>. For information on Natural England publications or if you require an alternative format, please contact the Natural England Enquiry Service on 0300 060 3900 or email <u>enquiries@naturalengland.org.uk</u>.

Copyright

This publication is published by Natural England under the Open Government Licence v3.0 for public sector information. You are encouraged to use, and reuse, information subject to certain conditions.

Natural England images and photographs are only available for non-commercial purposes. If any other photographs, images, or information such as maps, or data cannot be used commercially this will be made clear within the report.

For information regarding the use of maps or data see our guidance on <u>how to access</u> <u>Natural England's maps and data</u>.

© Natural England 2024

Catalogue code: NECR601

Report details

Author

Toby Abrehart

Natural England Project Manager

Jonathan Bustard

Contractor

Abrehart Ecology Limited, The Barn, Bridge Farm, Brandeston, Suffolk, IP13 7BP

Keywords

Vascular plants, SSSI, survey, North Thames Estuary & Marshes

Acknowledgements

Natural England would like to thank landowners for land access permission.

Citation

Abrehart Ecology. 2024. North Thames Estuary & Marshes Vascular Plant Survey. NECR601. Natural England.



Foreword

A botanical survey of rare and uncommon species was undertaken between Tilbury Fort and Mucking village to update records and assess the number and distribution of species across the survey area over the past two years and to inform proposals to enlarge the Mucking Flats and Marshes Site of Special Scientific Interest. The report does not itself make a case for designation, rather it provides an objective record of survey findings to support Natural England's independent assessment of special interest.

Natural England commission a range of reports from external contractors to provide evidence and advice to assist us in delivering our duties. The views in this report are those of the authors and do not necessarily represent those of Natural England.

Executive summary

Abrehart Ecology Ltd was commissioned by Natural England to undertake a botanical survey of rare and uncommon species which had previously been recorded in the survey area. A walkover survey of six survey compartments from Tilbury Fort to Mucking village was undertaken. The study aimed to update the records and assess the number and distribution of species across the survey area, to assess changes in habitats over the past two years. Records were made from the six areas from May to June 2024.

The six survey compartments were:

- -Enovert landfill site (compartment C), specifically sub-compartments C1 (Mucking Landfill South); C3 (Mucking Landfill North-West); C4 (Mucking Landfill North-East); C5 (Mucking Landfill West) and C7 (LTC Enovert Zone A).
- Ashfields Complex (compartment G), specifically sub-compartments G3 (Goshem's landfill); G4 (Freeport 50 acres); G5 (Goshem's Farm conservation area); G6 (Goshem's Pool); G7 (Ash B east); G8 (Ash B west); G9 (Ash C1); G10 (Ash C2); G11 (Ash C3); G12 (Ash A1); G13 (Ash A2); G14 (Ash A3); G15 Pylon area); G16 (Tilbury2 mitigation area).
- Area H2 (southern saline influenced area).
- Area J1 (Low Street Pit)
- Area J2 (European Metal Recycling site).
- Area C9 (Grassland adjacent to Linford Wood).

Additional opportunistic botanical records were taken from the Tilbury Fort Marshes compartment during the aquatic invertebrate survey, also commissioned by Natural England for the North Thames Estuary & Marshes project, published separately.

Summary of overall botanical value:

Artemisia absinthium – 2 records in the grasslands across Goshem's, G12 and G16 small stands present.

Bupleurum tenusissimum – 1 record from Coalhouse Fort only. It was recorded at this location in the 2022 survey and was persisting.

Carex divisa – 7 records from four compartments, Tilbury Fort outer marshes (TFM3 & 6) and south of Coalhouse Fort (E1, SSSI unit 2 &H2).

Hordeum marinum – 2 records from Enovert – C3

Inula conyza – 8 records all from G16 an area of calcareous grasslands adjacent to the railway track.

Lathyrus aphaca – 1 record of two plants in the middle of the Enovert Site – C4

Lepidium latifolium – 4 records from across three survey compartments, C4, G3 and TFM6.

Lotus tenuis – 13 records from across all the survey areas.

Medicago polymorpha – 4 records from Enovert (C3) and Goshem's (G3).

Oxybasis chenopodioides – 3 records from one G9 and 2 from just outside the site near G13.

Parapholis incurva – 4 records from three compartments across the survey area.

Petroselinum segetum – 1 record from G3 only.

Potentilla argentea – 1 record from Enovert - C6 only.

Puccinellia fasciculata – 6 records from across the survey area, H2, G3, G4 and G11.

Puccinellia rupestris – 3 records from two areas, G3 and H2.

Ranunculus sarduous – 4 records from two compartments, Enovert (C7) and Goshem's (G3).

Rumex palustris – 2 records from Enovert – C3 and Tilbury Fort Marshes (TFM8).

Rumex pulcher – 2 records from Goshem's – G4 only.

Ruppia maritima – 1 record from Coalhouse Fort only.

Trifolium glomeratum – 1 record from Enovert - C9.

Trifolium micranthum – 1 record from Enovert - C9.

Trifolium resupinatum – 2 records from Goshem's – G13

Trifolium squamosum –1 record from H2.

Trifolium subterraneum – 1 record from Enovert - C9.

Verbena officinalis – 2 records from two compartments, Enovert (C3) and J2

Vicia bithynica – 1 record from Enovert – C3

X Agropyron littoralis – 18 records from Goshem's (G3, 4, 12, 13 &14) and Enovert – C3 & 4.

Zannichellia palustris – 2 records from Goshem's (G3 &13).

Non-native species

Cotula australis – 1 record from north of Tilbury Fort

All photos in the report credited to Toby Abrehart, 2024.

Table 1 – Compartments, with plants species and frequency found during the 2024 survey. Cells left blank where data is unavailable.

| Species name | Threat Status | C – Enovert landfill | E - Coalhouse | H2 – seawall area | C9 – Linford grassland | J - Low Street | SSSI Unit 2 | Goshem's | Tilbury Fort |
|-------------------------|------------------|-------------------------|---------------|----------------------|---------------------------|----------------|-------------|----------|--------------|
| Artemisia absinthium | LC | | | | | | | 2 | |
| Bupleurum tenusissimum | VU (A2c) | | | | | | 1 | | |
| Carex divisa | VU (A2c) | | 1 | | | | 1 | | 4 |
| Cotula australis | | | | | | | | | 1 |
| Hordeum marinum | VU | 2 | | | | | | | |
| Inula conyza | | | | | | | | 8 | |
| Lathyrus aphaca | | 1 | | | | | | | |
| Lepidium latifolium | LC | 1 | | | | | | 3 | 1 |
| Lotus tenuis | | 6 | | 1 | | | | 6 | |
| Medicago polymorpha | LC | 3 | | | | | | 1 | |
| Oxybasis chenopodioides | | | | | | | | 1 | |
| Parapholis incurva | | 3 | | | | | | 1 | |
| Petroselenium segetum | | | | | | | | 1 | |
| Potentilla argentea | | 1 | | | | | | | |
| Puccinellia fasciculata | | | | 1 | | | | 5 | |
| Puccinellia rupestris | | | | 2 | | | | 1 | |
| Ranunculus sarduous | | 3 | | | | | | 1 | |
| Rumex palustris | | 1 | | | | | | | 1 |
| Rumex pulcher | | | | | | | | 2 | |
| Ruppia maritima | | | 1 | | | | | | |
| Trifolium glomeratum | | | | | 1 | | | | |
| Trifolium resupinatum | | | | | | | | 2 | |
| Trifolium squamosum | | | | 1 | | | | | |
| Trifolium subterraneum | | | | | 1 | | | | |
| Verbena officinalis | | 1 | | | | 1 | | | |
| Vicia bithynica | | 1 | | | | | | | |
| X Agropyron littoralis | | 3 | | | | 1 | | 14 | |
| Zannichellia palustris | | | | | | | | 2 | |

Contents

| Background | 9 |
|---|----|
| Field survey methodology | 9 |
| Sample point locations | 10 |
| Timing | 10 |
| Presence/absence, nil records and coverage | 10 |
| Limitations | 11 |
| Results | 11 |
| Enovert Mucking Landfill: sub-compartments C1, C3, C4, C5 & C7 | 11 |
| Coalhouse Fort & surrounds. Compartment E (E1-E5): | 14 |
| Field west of Coalhouse Fort (Compartment: H2) | 15 |
| Ashfields Complex (Compartment G) and G5 (Goshem's Farm Conservation Area) | 17 |
| Linford Wood (Sub-Compartment: C9) | 20 |
| Low Street Pit & Surrounds (Compartment 'J') | 20 |
| European Metal Recycling (EMR) area – Sub-Compartment J2 | 20 |
| Compartment TFM: Tilbury Fort and marshes | 21 |
| Discussion | 23 |
| Sustainability | 23 |
| Appendix 1. Survey Area | 27 |
| Appendix 2. Photo of the site and plants | 28 |
| Appendix 3. Species previously recorded in the survey area, prior to the 2022 and 2024 surveys. | |
| Appendix 4. Areas surveyed within each compartment. | 37 |
| Appendix 5 | 55 |

Background

Natural England is considering the enlargement of Mucking Flats & Marshes Site of Special Scientific Interest (SSSI) in order to recognise the national importance of a series of additional habitats and the species which they support. The proposed enlargement would be an important contribution towards nature recovery in the Thames Estuary. The Tilbury Fort to Mucking Flats and Marshes corridor on the Essex side of the River Thames is a key area for biodiversity. Efforts have been made over some years to influence land use change towards nature conservation after-uses to further strengthen these qualities.

The area includes post-industrial habitats with restored landfill/quarry and flooded pits, historic grazing marsh and arable farmland. It has a riverside setting, which supports a range of transitional habitats from the inter-tidal zone to coastal grasslands, scrublands and pockets of woodland. Several water bodies are also present with fringing scrub. Some areas are under active nature conservation management, but many areas have other primary land uses, with incidental wildlife value.

Natural England has commissioned an up-to-date field survey to provide records for vascular plants of conservation importance within the survey area (see Appendix 1). This survey will add to the existing body of evidence to enable Natural England to determine whether there are species present which qualify for selection under the Guidelines for the Selection of Biological SSSIs, Part 2: Detailed Guidelines for Habitats and Species, Chapter 11 and Chapter 15 for vascular plants respectively.

Field survey methodology

The field survey involved walking the survey compartments at appropriate times of year to obtain maximum coverage of the survey areas, targeting habitats and plant communities likely to support potentially qualifying species. Data and sample collection were undertaken by two surveyors, including an experienced on-site surveyor Toby Abrehart FLS, MCIEEM, FISC5 and a second team member responsible for recording, health and safety, and assisting with sample collection, Jordan Squire BSc (Hons) and Alister Killingsworth BSc (Hons), MSc, Grad CIEEM. Surveyors used their experience of recording plants to identify and search for suitable habitats to target populations of plants of conservation concern. All target species encountered were recorded. Records were supported with photographs and grid references. Photography was utilised where possible to enhance understanding of the survey area and plant populations. Where there was doubt over the identification of a plant, specimens or photos as appropriate were sent to national experts for confirmation. The focus of this survey was primarily species previously recorded in the survey area (see Appendix 2) but not to survey for them exclusively. Any other potentially qualifying species were also recorded.

Sample point locations

Survey locations were chosen once on site to allow the most suitable habitats for the species list provided to be surveyed for rather than be restricted to previous sample locations. Maps of land surveyed within each compartment are provided in Appendix 3. Land not surveyed was regarded as unsuitable for the target species, or otherwise was surveyed in 2022.

'Area': Covers the whole survey area as provided in maps by Natural England.

'Compartment': One of twelve distinct parcels of land within the overall study 'Area' (note that not all twelve were visited as part of this survey). Remaining compartments are covered by other survey reports within the overall survey programme.

'Sub-Compartment': Discrete zones within larger Compartments.

'Site': A portion of a compartment often with an individual separate name.

'Record': a record of a certain species at that location, which may be only a single plant, may be a group of plants or a stand. Additional notes are in the accompanying spreadsheet.

Timing

Three days were spent in the field from 18th to 20th June with additional opportunistic plant identification undertaken when carrying out the linked Natural England aquatic invertebrate surveys in July 2024. The field surveyor determined the ideal times to undertake surveys at specific locations, though the limited number of days for surveying meant that mid-June was optimal for the sites visited.

Presence/absence, nil records and coverage

The surveyor recorded locations of the notable species as presence/absence with accompanying information on population size (specified in more detail in the survey spreadsheet). For greater understanding of nil records of rare species with previous known records in a locality, comments are provided on time spent searching, habitat suitability and survey coverage.

Health and Safety

Not all survey compartments had been visited by Natural England staff in advance, and some areas were industrial in character. Appropriate risk assessments were carried out in discussion with site staff. Some sites were near residential areas, and horses or other stock may have been encountered. Health and safety regarding work in or near to water was considered, together with lone working procedures when lone working was undertaken. Appropriate safeguards in working around deep water and on friable and possibly slippery slopes, steep banks and any other hazards noted during prior or dynamic risk assessment were put in place.

Efforts were made to ensure that all landowners and their agents were fully sighted with the Natural England plans, and that any specific procedures and inductions as requested were adhered to.

Limitations

The survey start date meant that some of the vernal (Spring) species were less visible or identifiable during this survey effort along with later flowering species.

Results

Enovert Mucking Landfill: sub-compartments C1, C3, C4, C5 & C7.

This area comprises restored quarry and landfill sites. The majority of the compartment was dominated with maturing grasslands and developing scrub with larger areas of newly planted trees and managed grasslands. There are areas in the middle of the compartment where some chalk open habitat (C2) has been created. Towards the river in the east of the compartment there was an area that has been capped and where vegetation was developing. All of this compartment is saline in character with those areas closest to the River Thames the most saline. Note that sub-compartments C2 and C6 were not covered as part of this survey but have been covered previously.

The main species of interest that were found are associated with grassland edges and tracksides.

<u>Changes in communities</u>: There were two areas that have now been planted with a variety of native tree and shrub species (C7 and C4). The grasslands around these planted areas were variously mown and some areas (C4) had been sprayed with glyphosate. Previously these areas had been species poor grasslands.

The target assemblage species were, however, still present across the compartment. The only obvious changes were in the density and abundances of *Polypogon monspeliensis*. The annually disturbed habitats this requires had moved across the site with changes in areas worked as part of the site restoration. In time this species will become rare due to competition with more dominant grasses as was apparent in other more mature grasslands in C1, C5 and C3. All other species noted appeared to have changed little in distribution and abundance.

Table 2 – Enovert Mucking Landfill (Compartment C) survey results.

| Species | Number of records | Comments |
|----------------------------|-------------------|---|
| Hordeum marinum | 2 | This was found on the edges of vehicle tracks across the centre of the site – C3. |
| Lathyrus aphaca | 1 | Two s were found in maturing Fabaceae-rich grasslands. |
| Lotus tenuis | 6 | This was found across the compartment often in good numbers following the paths and tracks. It was generally absent from the more mature grassland areas. |
| Parapholis incurva | 3 | This was found sparsely in the middle of the site in areas of drying vehicle tracks - C1 & C3. |
| Polypogon monspeliensis | 6 | This was a common component in the early-succession grasslands shortly after restoration. In the older restored land, the numbers were greatly reduced though still present throughout the sward. A significant number of large robust plants were growing along the edge of the track leading back to the offices. |
| Potentilla argentea | 1 | A single plant was found in a broken concrete track – C6. |
| Ranunculus sardous | 3 | Scattered plants were found in grasslands in the north of the site – C7. |
| Rumex palustris | 1 | A single plant was found in the ditch running N-E – C3. |
| Trifolium subterraneum | 1 | A single plant was found in a broken concrete track – C7. |
| Verbena officinalis | 1 | This was found on the side of a roadway along the lake margin in short goose-grazed grasslands – C3. |

| Species | Number of records | Comments |
|------------------------|-------------------|--|
| Vicia bithynica | 1 | A single large plant was found in the more mature grasslands in the centre of the site - C3. |
| X Agropyron littoralis | 3 | Scattered colonies were found along the wet track edge within the abundant <i>Polypogon monspeliensis</i> , with additional plants found scattered across the developing grasslands. |



Photo 1. Grasslands along new planting.



Photo 2. Developing grasslands.





Photo 3. C1 Trackside vegetation.

Photo 4. Sprayed grasslands.

Coalhouse Fort & surrounds. Compartment E (E1-E5):

The grasslands south of the southern moat supported a coastal grassland with *Elytrigia* atherica and large stands of *Bolboscheonus maritima*. Within this habitat two more colonies of *Carex divisa* were recorded.

Changes in communities: there were no discernible changes in the main assemblage species across the Compartment.

Table 3 – Compartment E1-E5 survey results.

| Species | Number of records | Comments |
|------------------------|-------------------|--|
| Bupleurum tenusissimum | 1 | This was found in one area on the path side leading to the offshore tower. |
| Carex divisa | 2 | A large colony was found in the southern marsh grasslands. |
| Ruppia maritima | 1 | This was abundant in southern moat. |





Photo 5. Bupleurum tenuissimum.

Photo 6. Carex divisa.

Field west of Coalhouse Fort (Sub-Compartment: H2)

This was a small area of habitat on the landward side of the sea wall. Following a breach in the sea wall in 2019, a repair was carried out by the Environment Agency in Summer 2022. This work left an area of low-lying disturbed land that was seasonally flooded, and being so close to the sea this habitat was saline.

<u>Changes in communities</u>: This area of land had not previously been assessed by the surveyor, though it was noted previously that this area had recently been repaired and that the land behind the sea wall was still disturbed by this work. During this survey it was noted that a seasonally flooded lagoon had dried, leaving much exposed mud. These supported a range of uncommon grasses, but it was too early in the season to check for uncommon *Oxybasis* species.



Photo 7. Newly created saline grassland




Photo 8. Upper saltmarsh grasslands

Table 4: Sub-Compartment H2 survey results

| Species | Number of records | Comments |
|-------------------------|-------------------|--|
| Crepis biennis | 1 | This was found on the southern grassland. |
| Lotus tenuis | 1 | Numerous plants were scattered across the grasslands and track sides. Many plants were scattered across the main grasslands. |
| Puccinellia fasciculata | 1 | This was only present in the developing grasslands close to the arable field edge. |
| Puccinellia rupestris | 2 | Several plants were found scattered all along this seasonally flood lagoon edges. |
| Trifolium squamosum | 1 | A small number of plants were found along the disturbed grasslands behind the sea wall. |

Ashfields Complex (Compartment G) and G5 (Goshem's Farm Conservation Area)

These sub-compartments are all located to the east of Tilbury Port. The main species found here were associated with maturing grasslands, disturbed and ephemeral habitats. The western portion of the site was of restored grasslands and developing scrub. There were large areas of the site that were still having the old, pulverised fuel ash (PFA) removed and processed. Around these areas were areas of disturbed habitats that were becoming vegetated.

In other areas there had been capping with imported soil. Vegetation/grasslands were developing across much of the eastern side of the compartment. *Polypogon monspeliensis* was abundant across much of the southern portion of the site often as a dominant sward over acres of land. In the south-west *Blackstonia perfoliata* was notable in the ash around the half-moon habitat scrapes.

In the north-western areas (sub-compartments G14, G15 and G16) were mature grasslands with *Arrhenatherium elatius* and large stands of *Securigera varia* throughout. G16 is an area of Water Vole mitigation habitat creation with associated grasslands, wet ditch margins and mature grasslands. G5 is a conservation area that was difficult to access and supported a dense scrub with brambles and *Phragmites australis*.

There were a small number of changes across the compartment since the previous survey. This was mainly the maturing of previously recently disturbed grasslands in the south of the site. As these mature, some species are reduced especially *Polypogon monspeliensis*. It should be noted that much of this compartment was not previously surveyed by the author, and so limited direct comparisons are possible.

Table 5 – Compartment 'G' 'Ashfields Complex' survey results.

| Species | Number of records | Comments |
|----------------------|-------------------|---|
| Artemisia absinthium | 2 | A small number of stands were found scattered across the sub-compartments G12 and G16. |
| Inula conyza | 8 | This was found in the northern end of G16 in the grasslands. |
| Lepidium latifolium | 3 | This was found in two areas G3 and G11 in the mature grasslands. |
| Lotus tenuis | 6 | This was scattered across the compartment. Often large areas of the habitat were covered in this species. |

| Species | Number of records | Comments |
|-------------------------|-------------------|--|
| Oxybasis chenopodioides | 1 | This was found in a small ephemeral area of grassland in G9. |
| Paraphalis incurva | 1 | This was found in open disturbed areas of restored land. |
| Petroselenium segetum | 1 | A single plant was found in an open area of disturbed soils with developing grasslands. |
| Puccinellia fasciculata | 5 | This species was found scattered across the site in areas of ephemeral pools that had dried by the time of the survey. |
| Puccinellia rupestris | 1 | This was found in one of the ephemeral pools. |
| Ranunculus sardous | 1 | This was found scattered in the developing grasslands. |
| Rumex pulcher | 2 | This was found along the edge of a track to the south of the conservation area, totalling 22 plants. |
| Trifolium resupinatum | 2 | Two plants were found in sub-compartment G13 in maturing grasslands. |
| X Agropogon littoralis | 14 | This was scattered across the site in areas with abundant <i>Polypogon monspeliensis</i> . |
| Zannichellia palustris | 2 | This was found in the brackish dykes of G3 & G13. |





Photo 9. Ephemerally wet Ashfield – G3.

Photo 10. Crescent Ashfields - G12




Photo 11. Establishing grasslands- G5.



Photo 12. Ditch G13.

Linford Wood (Sub-Compartment: C9)

A Local Nature Reserve of open calcareous grasslands with scrub and a small area of wet woodland in the south and east.

Table 6 – Linford Wood survey results.

| Species | Number of records | Comments |
|----------------------|-------------------|-------------------------------------|
| Trifolium glomeratum | 1 | A single plant was found on a path. |
| Trifolium micranthum | 1 | A single plant was found on a path. |





Photo 13. Calcareous grasslands – C9. Photo 14. Calcareous grasslands – C9.

Low Street Pit & Surrounds (Compartment 'J')

European Metal Recycling (EMR) area – sub-compartment J2

This newly-surveyed compartment 'J' held three distinct survey areas within two sub-compartments. In the north was a skip and container storage area, with limited ruderal species scattered around the majority of the land, species of interest included *X Agropogon littoralis*. The remainder of the habitat was mature scrub and shrubs with no species of interest present.

There was an area of horse-grazed marshes near to the railway tracks, these were dominated by *Ranunculus bulbosus*. No target species were present in this part of subcompartment J2.

Low Street Pit area – sub-compartment J1

The third area to the south supported a range of mature grasslands, shrubs, developing woodlands. No target species were present in this sub-compartment.

Table 7 – 'Low Street Pit & Surrounds' (compartment J) survey results.

| Species | Number of records | Comments |
|------------------------|-------------------|---|
| Verbena officinalis | 1 | A small number of plants were found in one area only. |
| X Agropogon littoralis | 1 | A single plant was found in amongst both parents. |



Photo 15. Disturbed land - J2.

Photo 16. Maturing grasslands - J1.

Compartment TFM: Tilbury Fort and marshes

Abrehart Ecology was also contracted by Natural England for an aquatic invertebrate survey of the northern marshes at Tilbury Fort during 2024. As part of that separate contract, opportunistic botanical recording was undertaken and has been reported here for

convenience. A separate targeted survey of the northern marshes at Tilbury Fort was commissioned by Natural England during 2024, and this will be reported and published separately (please refer to the <u>Natural England Access to Evidence landing page for the North Thames Estuary & Marshes project</u>).

An area of horse-grazed marshes was dominated by a range of grass species with Hordeum secalinum a common component, there were several ephemeral ditches and pools across these marshes. Phragmites australis was scattered across the outer ditches with Bolboscheonus maritimus common in some of the ditch margins.

This area was not previously surveyed by the author but appears to have had a consistent management regime across the compartment.

Table 8 – Tilbury Fort and marshes survey results.

| Species | Number of records | Comments |
|---------------------|-------------------|---|
| Carex divisa | 4 | Several small stands were scattered across the outer marshes that are grazed by horses and pigs in TFM3 & TFM6. |
| Lepidium latifolium | 1 | Scattered stands were found in the grazed marshes. |
| Rumex palustris | 1 | A single plant was found in the northern ditch. |





Photo 17. Drying ditch – TFM6.

Photo 18. Ephemeral pool - TFM7.

Discussion

Forty-two species of interest of locally uncommon and rare plants were recorded as part of this survey and 200 records were made of scarce and uncommon species. The winter and spring preceding the survey had been wet and cool, and the abundance of some species may have increased compared to other years. The majority of the records came from the Ashfield's Complex and the Enovert Landfill compartments. These both supported extensive areas of grasslands that were in various stages of succession, with large areas recently worked with significant exposed soil. Large areas of established grasslands were also present. The most frequent of the rare species of interest was *X Agropogon littoralis* which was found across the Ashfield's Complex and Enovert Landfill compartments.

Changes in communities across the surveyed sites indicated that the most significant changes were where tree and shrub planting had been carried out across the north and eastern sides of the Enovert landfill site (Compartment C). In addition to this several areas of both Goshem's and Enovert had a range of developing and maturing grasslands.

Sustainability

The sustainability of many of the uncommon plant species found across the sites is varied. Many of the species recorded in this 2024 survey were species of ephemeral and transitional habitats that require regular disturbance for their survival.

Table 9 – Assessment of the sustainability of populations of uncommon plant species found during the survey.

| Species name | Sustainable population | Sustainability Assessment Notes |
|----------------------------|------------------------|--|
| Artemisia absinthium | Yes | Stands were scattered across the survey areas and previously known populations were still present. There is the chance for succession to a scrub habitat may reduce the extant populations. |
| Bupleurum tenusissimum | Yes | This was only found once in these surveys but, the habitats at Tilbury Fort were still extant and were likely to still support large populations. The habitat where this record was made was in the grasslands in front of the sea wall. There is limited habitat where this species will be able to move into with increasing tidal squeeze. The habitat to the rear of this location was blackthorn with a footpath behind. All other stable populations are to the rear of the sea wall within the survey area. |
| Carex divisa | Yes | This was common and dominant at the southern end of the Coalhouse Fort site. This population is unlikely to reduce unless <i>Bolboscheonus maritima</i> increases with increased salinity in the marshes. The population at the side of the road gully at Tilbury Fort, although it has been present for a long time, may be at risk from spraying of road works. New populations found in the northern Tilbury Marshes area are considered stable, even though the sites are horse grazed. |
| Catapodium marinum | Yes | This was found in very low numbers and is likely to persist at low levels across several compartments. This will persist in areas where there is disturbance, in particular the wetter vehicle ruts and where there are horse grazed habitats. |
| Cerastium semidecandrum | Yes | This was likely to be more common than the survey indicates. An earlier Spring survey is likely to have produced more records. It requires disturbed habitats which are dry in the spring including vehicle ruts in lighter soils and footpath edges. |
| Ceratophyllum submersum | Yes | Although only found once, at north Tilbury Marshes in a single ditch, it may be present in more locations. Habitats are suitable more widely across the survey area. Only clearance of the ditch and succession to <i>Bolboscheonus maritima</i> or <i>Phragmites australis</i> will affect this population. |
| Cotula australis | Yes | This invasive plant was found mainly at north Tilbury Fort and at G6 where it was present at a low density. It should be considered for eradication. |
| Crepis biennis | Yes | This was present mainly in coastal grasslands and on sea walls, these sea walls were managed with an annual cut, this seems to reduce competition from other species allowing this to persist in high numbers. In other sites it was present in unmanaged grasslands and could in time become out-competed by more rank vegetation without a cutting management regime. |

| Species name | Sustainable population | Sustainability Assessment Notes |
|-------------------------|------------------------|--|
| Hordeum marinum | Yes | Although only found in sub-compartment C3 in some vehicle tracks, it was still noted as abundant at Coalhouse Fort and Tilbury Fort. The ephemeral waterbodies and disturbed sea walls are essential for the continued survival of this species. Only changes in disturbance and winter flooding levels will affect this species. Winter flooding at Coalhouse Fort reduces competition and creates large areas of unvegetated habitat suitable for this species to become abundant. |
| Inula conyza | Yes | This was found in one calcareous area of habitat that abutted the railway track of G16. This habitat will persist as long as the scrub encroachment is maintained. |
| Lepidium latifolium | Yes | This rapidly expanding halophyte was common in many areas of grasslands near the river. There is little chance of this reducing in the future. |
| Lotus tenuis | Yes | This was common across the survey area and is at no risk other than from robust vegetation and scrub becoming dominant. Only succession from grasslands to a scrub habitat will reduce the abundance across the site. |
| Medicago polymorpha | Yes | This was found four times in C3 only, with low numbers of plants. Suitable habitat comprises lightly-vegetated short turf on slightly disturbed soils. It is likely to persist as long as some areas are still disturbed. |
| Oxybasis chenopodioides | Yes | This was found scattered in three areas, never in high densities, though scattered in loose colonies with <i>Oxybasis rubra</i> . It was always found in ephemeral habitats where water has receded in the summer, flowering late in the season. As long as these winter wet ephemeral habitats persist then this species will continue to occasionalupy the site. It is important that the wet areas dry in the summer. |
| Parapholis incurva | Yes | This was found scattered across C1 and C3 though only as occasional scattered plants, especially in areas of disturbed soils in vehicle tracks. In G3 this was scattered rarely in amongst the abundant <i>Polypogon monspeliensis</i> . It is likely to persist. |
| Polypogon monspeliensis | Yes | This was one of the most common plants in the survey, always found in ephemeral habitats, either in areas of receding waters in pools or in the soils used as capping on the restored landfills. It often formed extensive areas covering a hectare or more on the landfill sites. A couple of years post restoration other more dominant vegetation starts to establish pushing <i>Polypogon monspeliensis</i> and other ruderal species out. |
| Puccinellia fasciculata | Yes | This was found at four areas across the survey area, requires ephemeral wet areas to persist with limited competition. |
| Puccinellia rupestris | Yes | This was found twice at new sites in an area of restored land behind the sea wall at H2 and in G3. |

| Species name | Sustainable | Sustainability Assessment Notes | |
|------------------------|-------------|--|--|
| | population | , | |
| | | Only likely to persist if muds of receding winter | |
| Danis and a second and | V | flooded areas are maintained as such. | |
| Ranunculus sardous | Yes | This was scattered in the short mown or grazed | |
| | | coastal grasslands, as long as the management remains the populations should be stable. Only | |
| | | scrub encroachment and lack of mowing at the sites | |
| | | will prevent these populations from persisting. | |
| Rumex palustris | No | Two records in two areas this year, not present in | |
| _ | | the 2022 site survey. The sites where this was | |
| | | found will mature rapidly and the plants will be lost. | |
| | | Only intervention to create a regularly disturbed | |
| | | damp habitat will maintain the species. Previous | |
| | | known sites (2022 survey) were checked, and it was no longer present there indicating the | |
| | | ephemeral nature of the species. | |
| Rumex pulcher | Yes | This was found new to one site in G4 and still | |
| | | present in the two areas the well-known site at | |
| | | Coalhouse Fort where it was present in two distinct | |
| | | areas of the site. At the new site, it is likely to be | |
| | | lost due to developing vegetation and the more | |
| | | open sward will be lost that this species requires. The two known sites were not revisited, but as long | |
| | | as the established cutting regime is maintained then | |
| | | these populations should continue. | |
| Ruppia maritima | Yes | This was found commonly at Tilbury Fort and | |
| | | Coalhouse Fort in the moats and ditches. The only | |
| | | potential risk to the populations is a reduction in | |
| | | salinity in these systems. | |
| Trifolium glomeratum | Yes | This was only found in the short turf of the paths in Linford Wood. Not re-searched for in other sites. At | |
| | | no risk at this site as long as the footpaths are still | |
| | | walked as succession is likely to reduce the | |
| | | suitability of the open sward required. | |
| Trifolium resupinatum | No | This was found twice in one sub compartment in | |
| | | G13, may be out competed with increasing | |
| | | grassland dominance in this habitat. | |
| Trifolium squamosum | Yes | This was found new in only one area (H2), but | |
| | | noted as present at several sites behind the sea walls north of Coalhouse Fort, so presumed still | |
| | | extant in all older known sites. Disturbance in | |
| | | vehicle ruts and sides of tracks is required for this | |
| | | species. | |
| Trifolium subterraneum | Yes | This was only found once, but this disturbed short- | |
| | | grazed rubble path habitat is likely to persist for | |
| | | some time. Only re-making the path will remove the | |
| Verbena officinalis | Yes | habitat. This was found at two new sites. Still expected to | |
| Verbena Unicinalis | 165 | be present at previous sites as general conditions | |
| | | for this species have not changed since the 2022 | |
| | | survey. Succession to a less ruderal habitat will | |
| | | reduce this species presence. | |
| Vicia villosa | Yes | This was found in multiple sites in large quantities. | |
| | | Not expected to reduce unless there is considerable | |
| | | scrub encroachment and no grassland | |

| Species name | Sustainable population | Sustainability Assessment Notes |
|------------------------|------------------------|---|
| | | management. As with all the vetch species, all are dependent on pollination for seed production. A reduction in pollinators will reduce the potential for seed development and future generations of plants to be viable as populations. |
| Vicia bithynica | No | This was only found once and only one plant, likely to be out-competed soon. |
| X Agropyron littoralis | No | This rare hybrid grass was found in seven areas in the three compartments. Always found with both parents. All populations are unlikely to be ephemeral, depending on the grassland development. If semi-disturbed habitats are maintained then this should persist, but as soon as the habitat is over two years old it is likely to be outcompeted. |
| Zannichellia palustris | Yes | This was found new twice for this survey, several of the previous sites still hold many plants, so it is considered not at risk except from dredging or high salinity. |

Appendix 1. Survey Area

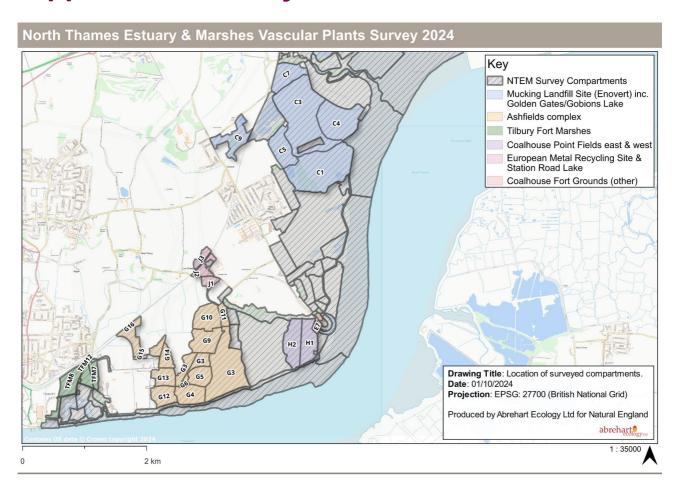


Figure 1: Location of surveyed compartments across the North Thames Estuary & Marshes site.

Appendix 2. Photo of the site and plants

All photos credited to Toby Abrehart.



Hordeum marinum – in vehicle ruts, still abundant across the sites.



Rumex pulcher – found new at Goshem's and still present at old sites.



Trifolium subterraneum – on rabbit grazed concrete path.



Carex divisa – new colonies at Tilbury Fort northern marshes and Coalhouse Fort and still present at other sites.



Medicago polymorpha - scattered in the south of the survey area.



Trifolium glomeratum – found rarely at Enovert.



Trifolium squamosum, new sites south of Coalhouse Fort, and still present in vehicle at one site but presumed present at all ruts behind the sea walls.



Bupleurum tenusissimum - Only seen previous sites.



Artemisia absinthium – Scattered in grasslands along the coast and in the more established grasslands inland.



Vervain – *Verbena officinalis* – Found twice at J2 and C3.



Lotus tenuis – Common across most of the survey areas.



Oxybasis chenopodioides – Found scattered at three sites in ephemeral muds.



Zannichellia palustris – Common in ditches.



Puccinellia fasciculata – found at new colonies in G3, G4 G11 and H2.



Polypogon monspeliensis – abundant in many sites of disturbed soils.



Parapholis incurva – scattered in old disturbed ephemeral vehicle tracks and in saline grasslands in the survey area.



Puccinellia rupestris - Found at pond.



X Agropogon littoralis – found with both parents at Enovert site.



Rumex palustris - found at the Enovert Site in drying ditch and at north Tilbury Marshes in ditch edge muds.



Lepidium latifolium - Scattered across the survey areas

Appendix 3. Species previously recorded in the survey area, prior to the 2022 and 2024 surveys.

Table 1: Species previously recorded in the survey area, prior to the 2022 and 2024 surveys. Rarity column left blank where rarity status not available. NT- near threatened, VU- vulnerable, LC- least concern, EN- endangered, NS- nationally scarce.

| Scientific name | Common Name | Threat Status | Rarity |
|-------------------------------|----------------------------|--------------------|--------------------------|
| Althaea officinalis | Marsh mallow | NT | NS |
| Anacamptis morio | Green winged Orchid | VU | |
| Artemisia absinthium | Wormwood | LC | Historic Decline |
| Artemisia maritima | Sea Wormwood | LC GB, NT Eng | |
| Asplenium adiantum- nigrum | Black Spleenwort | LC | Essex Listed |
| Asplenium ruta-muraria | Wall rue | LC | Essex Listed |
| Blitum bonus-henricus | Good King Henry | VU Archaeophyte | Essex Listed |
| Bupleurum tenuissimum | Slender Hare's ear | VU (A2c) | NS GB (Stroh et al 2013) |
| Carex divisa | Divided Sedge | VU (A2c) | NS GB (Stroh et al 2013) |
| Carlina vulgaris | Carline Thistle | LC GB, NT Eng | Essex Listed |
| Catapodium marinum | Sea Fern grass | LC | Essex Listed |
| Cerastium semidecandrum | Little Mouse ear | LC | Essex Listed |
| Chenopodiastrum murale | Nettle leaved Goosefoot | EN | |

| Scientific name | Common Name | Threat Status | Rarity |
|------------------------|------------------------------|-----------------|---|
| Chenopodium vulvaria | Stinking goosefoot | EN | Rare |
| Cochlearia anglica | English Scurvygrass | LC | Essex Listed |
| Clinopodium nepeta | Lesser Calamint | LC | NS |
| Crepis biennis | Rough Hawk's beard | LC | Essex Listed |
| Cynoglossum officinale | Hound's tongue | NT | Essex Listed |
| Dactylorhiza x grandis | A hybrid orchid | | Essex Listed |
| Dactylorhiza incarnata | Early Marsh orchid | (WL) | Historic Decline |
| Erophila verna | Common Whitlowgrass | LC GB, NT Eng | |
| Galium parisiense | Wall Bedstraw | VU native/alien | NS |
| Geranium rotundifolium | Round leaved Crane's bill | LC | Essex Listed |
| Hippophae rhamnoides | Sea Buckthorn | LC | NS prob intro at Essex sites |
| Hordeum marinum | Sea Barley | VU | NS GB (Stroh et al 2013) |
| Inula conyzae | Ploughman's spikenard | LC | Essex Listed |
| Jacobaea aquatica | Marsh Ragwort | LC GB, NT Eng | Essex Listed |
| Lepidium latifolium | Dittander | LC | previously NS, but not in Atlas 2020 |
| Limbarda crithmoides | Golden samphire | LC | NS GB (Stroh et al 2013) |
| Limonium vulgare | Common Sea lavender | LC GB, NT Eng | |

| Scientific name | Common Name | Threat Status | Rarity |
|----------------------------|--------------------------------------|---------------|--------------------------|
| Logfia minima | Small Cudweed | LC GB, NT Eng | |
| Lotus angustissimus | Slender Birdsfoot Trefoil | NT | NS |
| Lotus tenuis | Narrow leaved Bird's foot trefoil | LC | |
| Marrubium vulgare | White Horehound | LC | NS GB (Stroh et al 2013) |
| Medicago polymorpha | Toothed Medick | LC | NS |
| Moenchia erecta | Upright Chickweed | VU | |
| Myosotis discolor | Changing Forget me not | LC | Essex Listed |
| Myosotis ramossisima | Early Forget me not | LC | Essex Listed |
| Oenanthe lachenalii | Parsley Water dropwort | LC GB, NT Eng | |
| Origanum vulgare | Wild Marjoram | LC | Essex Listed |
| Oxybasis glauca | Oak leaved Goosefoot | VU | NS |
| Oxybasis chenopodioides | Saltmarsh Goosefoot | LC | NS GB (Stroh et al 2013) |
| Parapholis incurva | Curved Hard grass | LC | NS GB (Stroh et al 2013) |
| Poa bulbosa | Bulbous Meadow grass | LS | NS |
| Polycarpon tetraphyllum | Four-leaved Allseed | LC | NS |
| Polypogon monspeliensis | Annual Beard grass | LC | NS GB (Stroh et al 2013) |
| Potentilla argentea | Hoary Cinquefoil | NT | |

| Scientific name | Common Name | Threat Status | Rarity |
|-------------------------|-----------------------------|-----------------|--------------------------|
| Puccinellia fasciculata | Borrer's Saltmarsh grass | NT | NS |
| Ranunculus sardous | Hairy Buttercup | LC | |
| Rumex hydrolapathum | Water Dock | LC | Essex Listed |
| Rumex maritimus | Golden Dock | LC | NS GB (Stroh et al 2013) |
| Rumex pulcher | Fiddle Dock | LC | Essex Listed |
| Salicornia fragilis | Yellow Glasswort | LC | NS |
| Salvia verbenaca | Wild Clary | NT | Essex Listed |
| Sarcocornia perennis | Perennial Glasswort | LC | NS |
| Saxifraga granulata | Meadow Saxifrage | LC | Historic Decline |
| Saxifraga tridactylites | Rue-leaved Saxifrage | LC | Essex Listed |
| Scilla autumnalis | Autumn Squill | LC | NS |
| Spiranthes spiralis | Autumn Lady's tresses | NT | NS |
| Stellaria pallida | Lesser Chickweed | LC | Essex Listed |
| Stratiotes aloides | Water Soldier | LC Native/alien | NS GB (Stroh et al 2013) |
| Trifolium fragiferum | Strawberry Clover | VU | |

Appendix 4. Areas surveyed within each compartment.

Compartment C

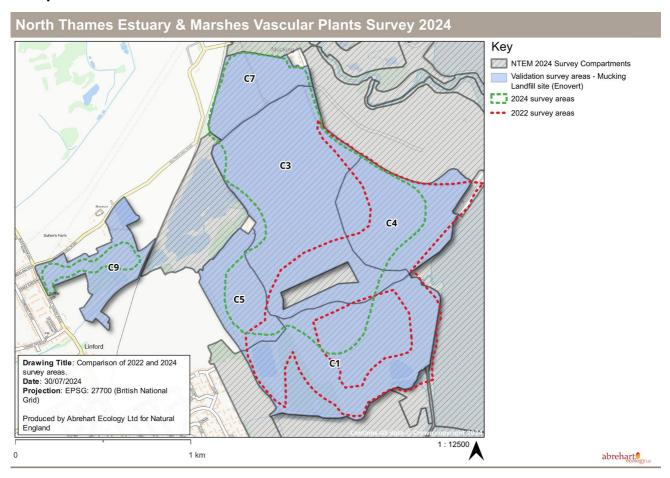


Figure 2: 2022 and 2024 survey areas within Mucking Landfill site (Enovert)

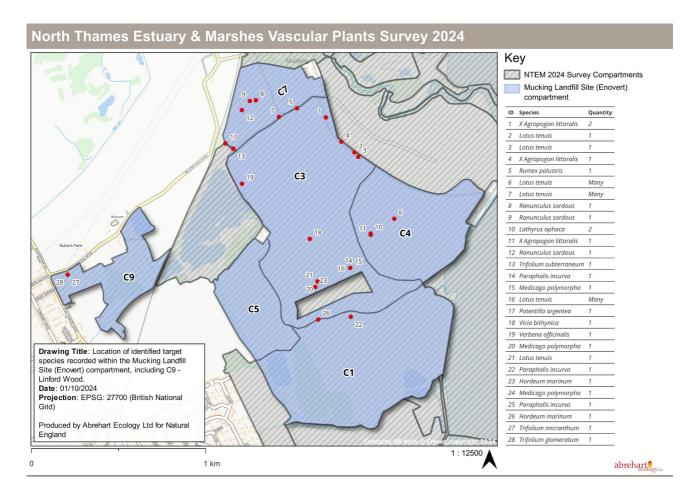


Figure 3: Location of identified target species recorded within the Mucking Landfill Site (Enovert) compartment, including C9- Linford Wood. Red dots mark the location of identified target species.

Table 2: ID number of identified target species recorded within survey area and quantity found.

| ID | Species name | Quantity |
|----|------------------------|----------|
| 1 | X Agropogon littoralis | 2 |
| 2 | Lotus tenuis | 1 |
| 3 | Lotus tenuis | 1 |
| 4 | X Agropogon littoralis | 1 |
| 5 | Rumex palustris | 1 |
| 6 | Lotus tenuis | Many |
| 7 | Lotus tenuis | Many |
| 8 | Ranunculus sardous | 1 |
| 9 | Ranunculus sardous | 1 |
| 10 | Lathyrus aphaca | 2 |
| 11 | X Agropogon littoralis | 1 |
| 12 | Ranunculus sardous | 1 |
| 13 | Trifolium subterraneum | 1 |
| 14 | Paraphalis incurva | 1 |
| 15 | Medicago polymorpha | 1 |
| 16 | Lotus tenuis | Many |

| ID | Species name | Quantity |
|----|----------------------|----------|
| 17 | Potentilla argentea | 1 |
| 18 | Vicia bithynica | 1 |
| 19 | Verbena officinalis | 1 |
| 20 | Medicago polymorpha | 1 |
| 21 | Lotus tenuis | 1 |
| 22 | Paraphalis incurva | 1 |
| 23 | Hordeum marinum | 1 |
| 24 | Medicago polymorpho | 1 |
| 25 | Paraphalis incurva | 1 |
| 26 | Hordeum marinum | 1 |
| 27 | Trifolium micranthum | 1 |
| 28 | Trifolium glomeratum | 1 |

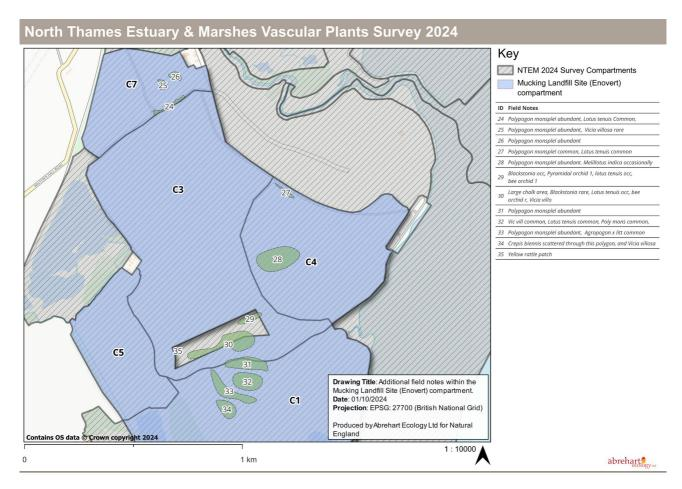


Figure 4: Additional field notes within the Mucking Landfill Site (Enovert) compartment, marked by green polygons.

Table 32: Sampling ID number and field notes for each point, including species found and abundance.

| ID | Field notes |
|----|---|
| 24 | Polypogon monspeliensis abundant, Lotus tenuis common |
| 25 | Polypogon monspeliensis abundant, Vicia villosa rare |
| 26 | Polypogon monspeliensis abundant |
| 27 | Polypogon monspeliensis common, Lotus tenuis common |
| 28 | Polypogon monspeliensis abundant. Melilotus indica occasional |
| 29 | Blackstonia occasional, Pyramidal orchid 1, Lotus tenuis occasional, bee orchid 1 |
| 30 | Large chalk area, Blackstonia rare, Lotus tenuis occasional, bee orchid rare, Vicia villosa |
| 31 | Polypogon monspeliensis abundant |
| 32 | Vicia villosa common, Lotus tenuis common, Polypogon monspeliensis common |
| 33 | Polypogon monspeliensis abundant, X Agropogon littoralis common |
| 34 | Crepis biennis scattered through this polygon, and Vicia villosa |
| 35 | Yellow rattle patch |



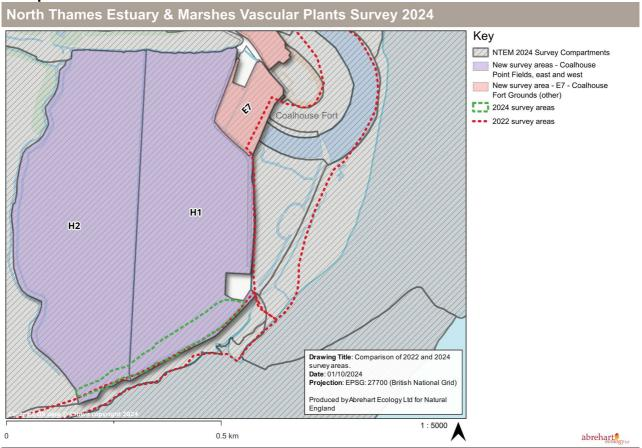


Figure 5: Comparison of 2022 and 2024 survey areas at Coalhouse Point Fields, east and west and E7- Coalhouse Fort Grounds (other).

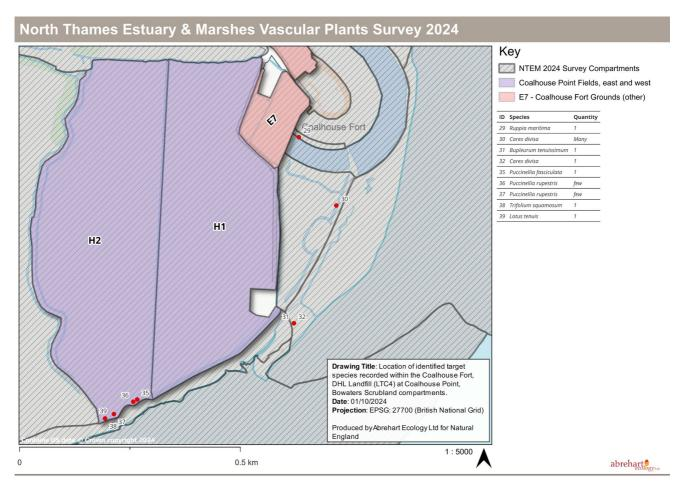


Figure 6: Location of identified target species recorded within the Coalhouse Fort, DHL Landfill (LTC4) at Coalhouse Point, Bowaters Scrubland compartments. Red dots mark the location of identified target species.

Table 43: Sample ID of identified target species recorded within the survey area, species name and quantity

| ID | Species name | Quantity |
|----|-------------------------|----------|
| 29 | Ruppia maritima | 1 |
| 30 | Corex divisa | Many |
| 31 | Bupleurum tenuissimum | 1 |
| 32 | Corex divisa | 1 |
| 35 | Puccinellia fasciculata | 1 |
| 36 | Puccinellia rupestris | Few |
| 37 | Puccinellia rupestris | Few |
| 38 | Trifolium squamosum | 1 |
| 39 | Lotus tenuis | 1 |

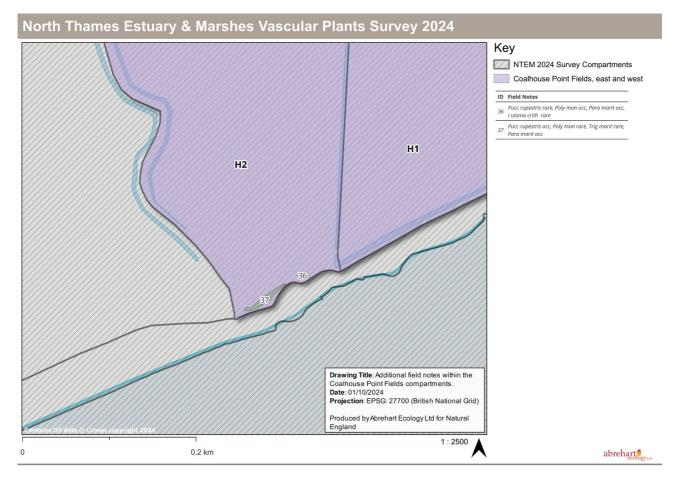


Figure 7: Additional field notes within the Coalhouse Point Fields, east and west compartments. Compartments marked by green polygons.

Table 54: ID and field notes for Coalhouse Points Fields survey area.

| ID | Field Notes |
|----|---|
| 36 | Puccinellia rupestris rare, Polypogon monspeliensis occasional, Parapholis incurva occasional, Limbardia crithmoides rare |
| 37 | Puccinellia rupestris occasional, Polypogon monspeliensis rare, Triglochin maritima rare, Parapholis incurva occasional. |

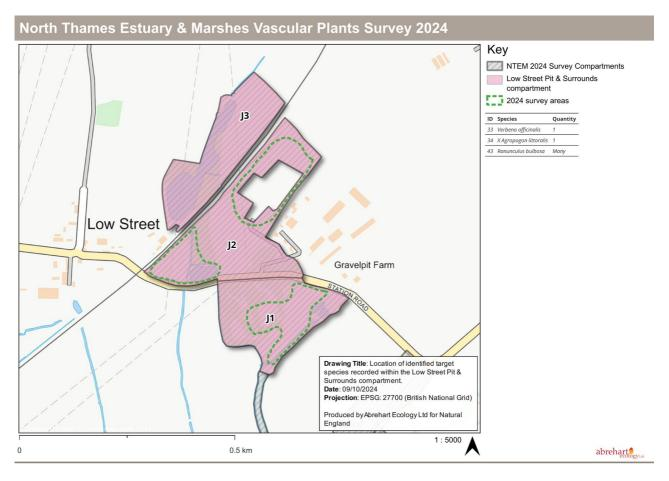


Figure 8: 2024 area surveyed within the 'Low Street Pit & Surrounds' compartment.

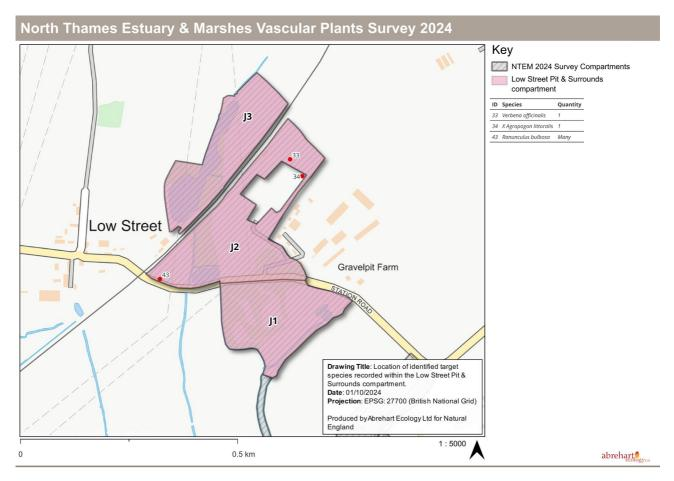


Figure 9: Location of identified target species recorded within the Low Street Pit and Surrounds compartment. Red dots mark the location of identified target species.

Table 6: ID number, species name and quantity recorded within the Low Street Pit & Surrounds compartment.

| ID | Species | Quantity |
|----|------------------------|----------|
| 33 | Verbena officinalis | 1 |
| 34 | X Agropogon littoralis | 1 |
| 43 | Ranunculos bulbosa | Many |

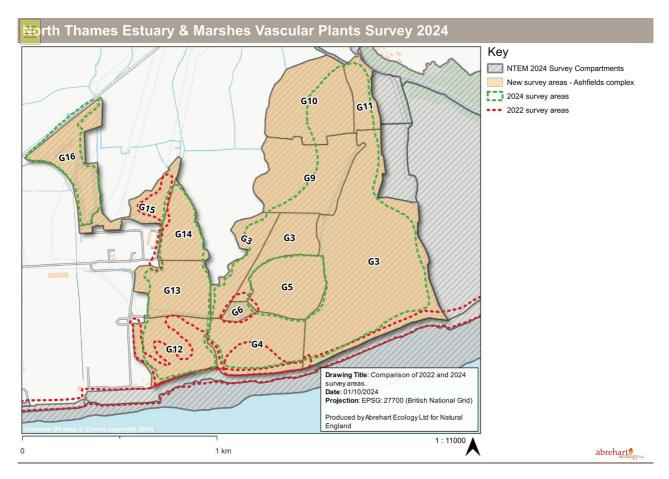


Figure 10: Comparison of 2022 and 2024 survey areas at Ashfields complex.

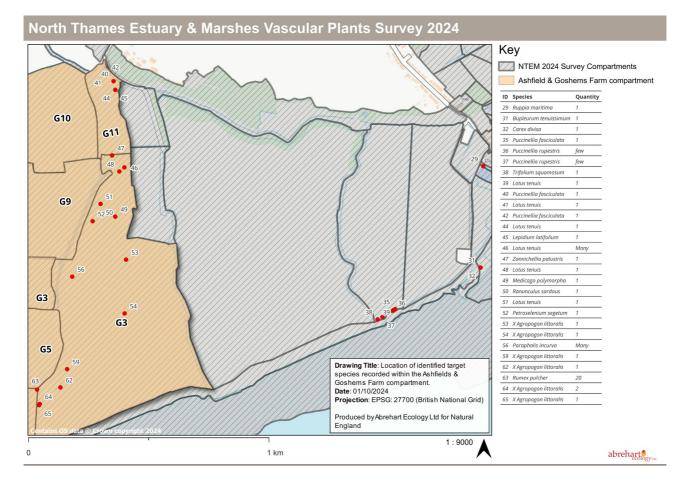


Figure 11: Location of identified target species recorded within the Ashfields & Goshems Farm compartment. Red dots mark the location of identified target species.

Table 7: Location of identified target species recorded within the Ashfields & Goshems Farm compartment. Red dots mark the location of identified target species.

| ID | Species | Quantity |
|----|-------------------------|----------|
| 29 | Ruppia maritima | 1 |
| 31 | Bupleurum tenuissimum | 1 |
| 32 | Carex divisa | 1 |
| 35 | Puccinellia fasciculata | 1 |
| 36 | Puccinellia rupestris | Few |
| 37 | Puccinellia rupestris | Few |
| 38 | Trifolium squamosum | 1 |
| 39 | Lotus tenuis | 1 |
| 40 | Puccinellia fasciculata | 1 |
| 41 | Lotus tenuis | 1 |
| 42 | Puccinellia fasciculata | 1 |
| 44 | Lotus tenuis | 1 |

| ID | Species | Quantity |
|----|------------------------|----------|
| 45 | Lepidium latifolium | 1 |
| 46 | Lotus tenuis | Many |
| 47 | Zannichellia palustris | 1 |
| 48 | Lotus tenuis | 1 |
| 49 | Medicago polymorpha | 1 |
| 50 | Ranunculus sardous | 1 |
| 51 | Lotus tenuis | 1 |
| 52 | Petroselenium segetum | 1 |
| 53 | X Agropogon littoralis | 1 |
| 54 | X Agropogon littoralis | 1 |
| 56 | Paraphalis incurva | Many |
| 59 | X Agropogon littoralis | 1 |
| 62 | X Agropogon littoralis | 1 |
| 63 | Rumex pulcher | 20 |
| 64 | X Agropogon littoralis | 2 |
| 65 | X Agropogon littoralis | 1 |

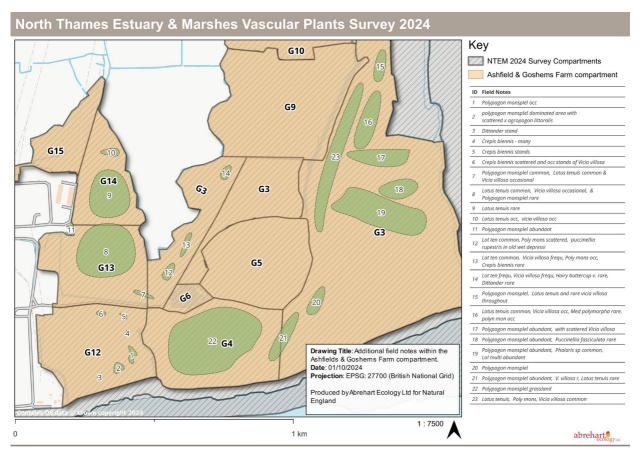


Figure 12: Additional field notes within the Ashfields & Goshems Farm compartment. Compartments marked by green polygons.

Table 8: ID number and field notes for the Ashfields & Goshems Farm compartment.

| ID | Field notes | |
|----|--|--|
| 1 | Polypogon monspeliensis occasional | |
| 2 | Polypogon monspeliensis dominated area with scattered x Agropogon littoralis | |
| 3 | Dittander stand | |
| 4 | Crepis biennis - many | |
| 5 | Crepis biennis stands | |
| 6 | Crepis biennis scattered and occasional stands of Vicia villosa | |
| 7 | Polypogon monspeliensis common, Lotus tenuis common & Vicia villosa occasional | |
| 8 | Lotus tenuis common, Vicia villosa occasional, & Polypogon monspeliensis rare | |
| 9 | Lotus tenuis rare | |
| 10 | Lotus tenuis occasional, Vicia villosa occasional | |
| 11 | Polypogon monspeliensis abundant | |

| ID | Field notes | |
|----|---|--|
| 12 | Lotus tenuis common, Polypogon monspeliensis scattered, Puccinelia rupestris in old wet depression | |
| 13 | Lotus tenuis common, Vicia villosa frequent, Polypogon monspeliensis occasional, Crepis biennis rare | |
| 14 | Lotus tenuis frequent, Vicia villosa frequent, Hairy buttercup very rare, Dittander rare | |
| 15 | Polypogon monspeliensis, Lotus tenuis and rare Vicia villosa throughout | |
| 16 | Lotus tenuis common, Vicia villosa occasional, Medicago polymorpha rare, Polypogon monspeliensis occasional | |
| 17 | Polypogon monspeliensis abundant, with scattered Vicia villosa | |
| 18 | Polypogon monspeliensis abundant, Puccinellia fasciculata rare | |
| 19 | Polypogon monspeliensis abundant, Phaloris sp. common, Lolium multiflorum abundant | |
| 20 | Polypogon monspeliensis | |
| 21 | Polypogon monspeliensis abundant, Vicia villosa rare, Lotus tenuis rare | |
| 22 | Polypogon monspeliensis grassland | |

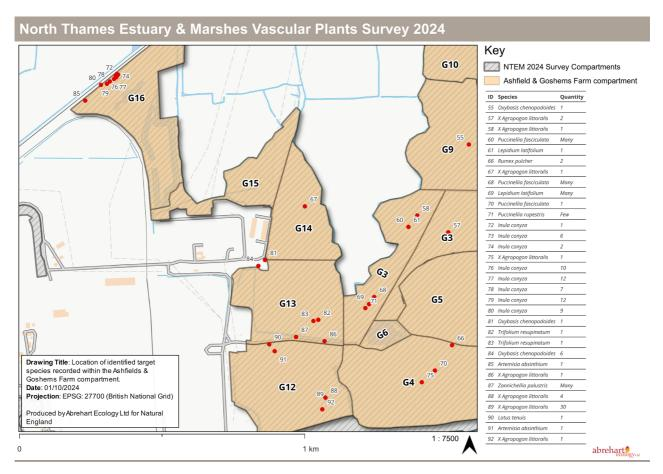


Figure 13: Location of identified target species recorded within the Ashfields & Goshems Farm compartment. Red dots mark the location of identified target species.

Table 9: ID number and field notes for the Ashfields & Goshems Farm compartment.

| ID | Species | Quantity |
|----|-------------------------|----------|
| 55 | Oxybasis chenopodioides | 1 |
| 57 | X Agropogon littoralis | 2 |
| 58 | X Agropogon littoralis | 1 |
| 60 | Puccinellia fasciculata | Many |
| 61 | Lepidium latifolium | 1 |
| 66 | Rumex pulcher | 2 |
| 67 | X Agropogon littoralis | 1 |
| 68 | Puccinellia fasciculata | Many |
| 69 | Lepidium latifolium | Many |
| 70 | Puccinellia fasciculata | 1 |
| 71 | Puccinellia rupestris | Fewer |
| 72 | Inula conyza | 1 |
| 73 | Inula conyza | 6 |
| 74 | Inula conyza | 2 |

| ID | Species | Quantity |
|----|-------------------------|----------|
| 75 | X Agropogon littoralis | 1 |
| 76 | Inula conyza | 10 |
| 77 | Inula conyza | 12 |
| 78 | Inula conyza | 7 |
| 79 | Inula conyza | 12 |
| 80 | Inula conyza | 9 |
| 81 | Oxybasis chenopodioides | 1 |
| 82 | Trifolium resupinatum | 1 |
| 83 | Trifolium resupinatum | 1 |
| 84 | Oxybasis chenopodioides | 6 |
| 85 | Artemisia absinthium | 1 |
| 86 | X Agropogon littoralis | 1 |
| 87 | Zannichellia palustris | Many |
| 88 | X Agropogon littoralis | 4 |
| 89 | X Agropogon littoralis | 30 |
| 90 | Lotus tenuis | 1 |
| 91 | Artemisia absinthium | 1 |
| 92 | X Agropogon littoralis | 1 |

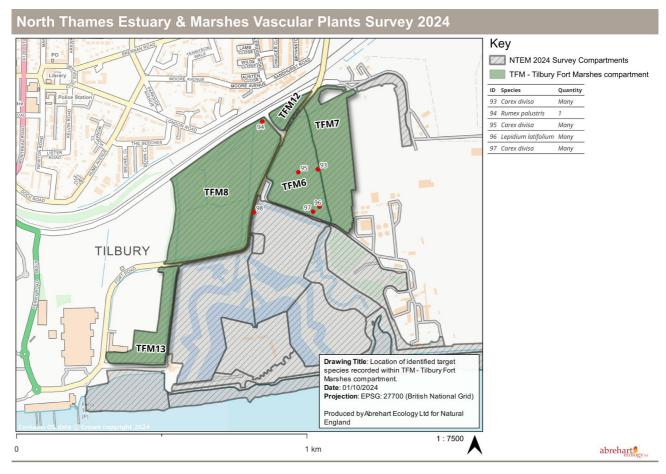


Figure 14: Location of identified target species recorded within Tilbury Fort Marshes (TFM) compartment. Red dots mark the location of identified target species.

Table 5: ID number, species name and quantity of identified target species recorded within Tilbury Fort Marshes compartment.

| ID | Species | Quantity |
|----|---------------------|----------|
| 93 | Carex divisa | Many |
| 94 | Rumex palustris | 1 |
| 95 | Carex divisa | Many |
| 96 | Lepidium latifolium | Many |
| 97 | Carex divisa | Many |

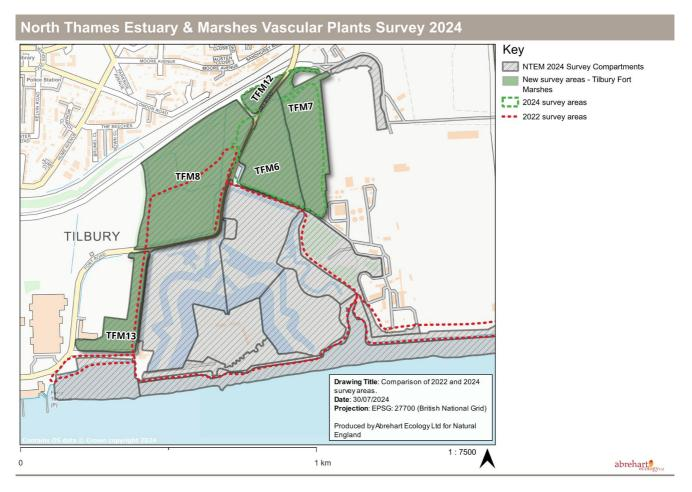


Figure 15: Comparison of 2022 and 2024 survey areas at Tilbury Fort Marshes (TFM).

Appendix 5

Table 11: Full species record of vascular plant survey. Cells left blank where data not available.

| Species name | Recorder name | Certainty | Identified by | Stage | Quantity | Site name | Grid Ref | Date | Habitat | Comment |
|---------------------------|------------------|-----------|------------------|-----------|----------|-----------|------------------|--------------------|---------------------------------|---------|
| Agrostis gigantea | Toby Abrehart | Y | Toby Abrehart | Flowering | Many | G3 | TQ6667 475802 | 19/0 6/20 24 | Track side - disturbed soils | |
| Allium vineale | Toby Abrehart | Y | Toby Abrehart | Flowering | 4 plants | C3 | TQ6895 279868 | 19/0 6/20 24 | Track side - disturbed soils | |
| Allium vineale | Toby Abrehart | Y | Toby Abrehart | Flowering | 2 plants | C9 | TQ6732 679799 | 19/0 6/20 24 | Track side - disturbed soils | |
| Allium vineale | Toby Abrehart | Y | Toby Abrehart | Flowering | 1 plant | SSSI2 | TQ6899 976295 | 19/0 6/20 24 | Track side - disturbed soils | |
| Anacamptis pyramidalis | Toby Abrehart | Y | Toby Abrehart | Flowering | 3 plants | C3 | TQ6871 680012 | 19/0 6/20 24 | Grasslands | |
| Anacamptis pyramidalis | Toby Abrehart | Y | Toby Abrehart | Flowering | 1 patch | C7 | TQ6831 180538 | 19/0 6/20 24 | Grasslands | |
| Anisantha diandra | Toby Abrehart | Y | Toby Abrehart | Flowering | 1 patch | C7 | TQ6831 180538 | 19/0 6/20 24 | Track side - disturbed soils | |
| Anisantha diandra | Toby Abrehart | Y | Toby Abrehart | Flowering | 1 patch | G3 | TQ6740 276529 | 19/0 6/20 24 | Track side - disturbed soils | |
| Artemisia absinthium | Toby Abrehart | Y | Toby Abrehart | Flowering | 1 patch | G12 | TQ6642 975775 | 20/0 6/20 24 | Grasslands | |
| Artemisia absinthium | Toby Abrehart | Y | Toby Abrehart | Flowering | 1 patch | G16 | TQ6576 576654 | 20/0 6/20 24 | Grasslands | |

| Species name | Recorder name | Certainty | Identified by | Stage | Quantity | Site name | Grid Ref | Date | Habitat | Comment |
|--------------------------|------------------|-----------|------------------|-----------|----------|-----------|------------------|--------------------|---------------------------------|-----------------------|
| Bromus madritensis | Toby Abrehart | Y | Toby Abrehart | Flowering | 1 patch | C3 | TQ6850 979975 | 19/0 6/20 24 | Track side - disturbed soils | |
| Bromus madritensis | Toby Abrehart | Y | Toby Abrehart | Flowering | 1 patch | C4 | TQ6921 280272 | 19/0 6/20 24 | Track side - disturbed soils | |
| Bromus madritensis | Toby Abrehart | Y | Toby Abrehart | Flowering | 1 patch | | TQ6637 376092 | 20/0 6/20 24 | Track side - disturbed soils | 2m x 5m stand |
| Bupleurum tenuissimum | Toby Abrehart | Y | Toby Abrehart | Flowering | 1 patch | SSSI2 | TQ6899 976295 | 19/0 6/20 24 | In coastal grasslands | |
| Capella rubella | Toby Abrehart | Y | Toby Abrehart | Flowering | 1 Plant | C1 | TQ6896 779478 | 19/0 6/20 24 | Track side - disturbed soils | |
| Capella rubella | Toby Abrehart | Y | Toby Abrehart | Flowering | 2 Plant | C7 | TQ6866 380802 | 19/0 6/20 24 | Track side - disturbed soils | |
| Capella rubella | Toby Abrehart | Y | Toby Abrehart | Flowering | 3 Plant | J2 | TQ6712 377743 | 19/0 6/20 24 | Track side - disturbed soils | |
| Carex divisa | Toby Abrehart | Y | Toby Abrehart | Flowering | 1 Patch | E1 | TQ6909 576562 | 19/0 6/20 24 | In coastal grasslands | 2m x 2m stand |
| Carex divisa | Toby Abrehart | Y | Toby Abrehart | Flowering | 1 Patch | SSSI2 | TQ6899 976295 | 19/0 6/20 24 | In coastal grasslands | |
| Carex divisa | Toby Abrehart | Y | Toby Abrehart | Flowering | 1 Patch | TFM3 | TQ6508 675809 | 20/0 6/20 24 | In coastal grasslands | Patch on side of road |
| Carex divisa | Toby Abrehart | Y | Toby Abrehart | Flowering | 1 Patch | TFM6 | TQ6523 975947 | 20/0 6/20 24 | In coastal grasslands | Large patch |

| Species name | Recorder name | Certainty | Identified by | Stage | Quantity | Site name | Grid Ref | Date | Habitat | Comment |
|--------------------------------|------------------|-----------|------------------|-----------|--------------------|--------------|------------------|--------------------|---------------------------------|-----------------|
| Carex divisa | Toby Abrehart | Y | Toby Abrehart | Flowering | 1 Patch | TFM6 | TQ6530 675957 | 20/0 6/20 24 | In coastal grasslands | Patch bank side |
| Carex divisa | Toby Abrehart | Y | Toby Abrehart | Flowering | 1 Patch | TFM6 | TQ6529 075811 | 20/0 6/20 24 | In coastal grasslands | Large patch |
| Carex divulsa ssp. learsii | Toby Abrehart | Y | Toby Abrehart | Flowering | 1 Patch | C9 | TQ6737 379747 | 19/0 6/20 24 | Grasslands | |
| Carex muricata | Toby Abrehart | Y | Toby Abrehart | Flowering | Several Patches | J1 | TQ6727 877511 | 19/0 6/20 24 | Grasslands | Multiple stands |
| Carlina vulgaris | Toby Abrehart | Y | Toby Abrehart | Flowering | 1 Patch | C9 | TQ6746 479792 | 19/0 6/20 24 | Calcareous Grasslands | |
| Carlina vulgaris | Toby Abrehart | Y | Toby Abrehart | Flowering | 1 Patch | C9 | TQ6730 679792 | 19/0 6/20 24 | Calcareous Grasslands | |
| Catapodium marinum | Toby Abrehart | Y | Toby Abrehart | Flowering | 1 Patch | C4 | TQ6921 280223 | 19/0 6/20 24 | Track side - disturbed soils | |
| Catapodium marinum | Toby Abrehart | Y | Toby Abrehart | Flowering | 1 Patch | C7 | TQ6827 680531 | 19/0 6/20 24 | Track side - disturbed soils | |
| Cerastium semidecandru m | Toby Abrehart | Y | Toby Abrehart | Flowering | 1 Patch | C9 | TQ6732 579807 | 19/0 6/20 24 | Track side - disturbed soils | Rare |
| Cerastium semidecandru m | Toby Abrehart | Y | Toby Abrehart | Flowering | 1 Patch | G12 | TQ6658 675581 | 20/0 6/20 24 | Track side - disturbed soils | Rare |
| Cerastium semidecandru m | Toby Abrehart | Y | Toby Abrehart | Flowering | 1 Patch | J2 | TQ6714 277695 | 19/0 6/20 24 | Track side - disturbed soils | |

| Species name | Recorder name | Certainty | Identified by | Stage | Quantity | Site name | Grid Ref | Date | Habitat | Comment |
|-------------------------|------------------|-----------|------------------|-----------|-----------|--------------|------------------|--------------------|---------------------------------|-----------|
| Cochlearia anglica | Toby Abrehart | Y | Toby Abrehart | Flowering | 1 Patch | C7 | TQ6859 180854 | 19/0 6/20 24 | Track side - disturbed soils | |
| Cotula coronopifolia | Toby Abrehart | Y | Toby Abrehart | Flowering | 1 Patch | G6 | TQ6675 975828 | 19/0 6/20 24 | Ditch | |
| Crepis biennis | Toby Abrehart | Y | Toby Abrehart | Flowering | 1 Patch | C1 | TQ6888 679419 | 19/0 6/20 24 | Grasslands | |
| Crepis biennis | Toby Abrehart | Y | Toby Abrehart | Flowering | 1 Patch | C2 | TQ6893 179722 | 19/0 6/20 24 | Grasslands | |
| Crepis biennis | Toby Abrehart | Y | Toby Abrehart | Flowering | 1 Patch | C3 | TQ6842 080624 | 19/0 6/20 24 | Grasslands | |
| Crepis biennis | Toby Abrehart | Y | Toby Abrehart | Flowering | 1 Patch | C3 | TQ6899 480484 | 19/0 6/20 24 | Grasslands | |
| Crepis biennis | Toby Abrehart | Y | Toby Abrehart | Flowering | 1 Patch | C3 | TQ6871 680012 | 19/0 6/20 24 | Grasslands | |
| Crepis biennis | Toby Abrehart | Y | Toby Abrehart | Flowering | 1 Patch | C9 | TQ6732 679799 | 19/0 6/20 24 | Grasslands | |
| Crepis biennis | Toby Abrehart | Y | Toby Abrehart | Flowering | 20 plants | G12 | TQ6654 875540 | 20/0 6/20 24 | Grasslands | |
| Crepis biennis | Toby Abrehart | Y | Toby Abrehart | Flowering | Many | G12 | TQ6650 775767 | 20/0 6/20 24 | Grasslands | Scattered |
| Crepis biennis | Toby Abrehart | Y | Toby Abrehart | Flowering | 6 plants | G12 | TQ6641 075799 | 20/0 6/20 24 | Grasslands | |

| Species name | Recorder name | Certainty | Identified by | Stage | Quantity | Site name | Grid Ref | Date | Habitat | Comment |
|--------------------|------------------|-----------|------------------|-----------|-----------|--------------|------------------|--------------------|---------------------------------|------------------|
| Crepis biennis | Toby Abrehart | Y | Toby Abrehart | Flowering | 1 Patch | G3 | TQ6741 976560 | 19/0 6/20 24 | Grasslands | |
| Crepis biennis | Toby Abrehart | Y | Toby Abrehart | Flowering | 1 Patch | H2 | TQ6856 676079 | 19/0 6/20 24 | Grasslands | |
| Crepis biennis | Toby Abrehart | Y | Toby Abrehart | Flowering | 1 Patch | J2 | TQ6730 277846 | 19/0 6/20 24 | Grasslands | |
| Crepis biennis | Toby Abrehart | Y | Toby Abrehart | Flowering | 1 Patch | J2 | TQ6716 977591 | 19/0 6/20 24 | Grasslands | |
| Hordeum marinum | Toby Abrehart | Y | Toby Abrehart | Flowering | 1 Patch | C3 | TQ6876 479549 | 19/0 6/20 24 | Track side - disturbed soils | |
| Hordeum marinum | Toby Abrehart | Y | Toby Abrehart | Flowering | 1 Patch | C3 | TQ6874 779736 | 19/0 6/20 24 | Track side - disturbed soils | In vehicle track |
| Inula conyza | Toby Abrehart | Y | Toby Abrehart | Flowering | 1 Patch | G16 | TQ6588 076745 | 20/0 6/20 24 | Calcareous Grasslands | |
| Inula conyza | Toby Abrehart | Y | Toby Abrehart | Flowering | 10 plants | G16 | TQ6587 476736 | 20/0 6/20 24 | Calcareous Grasslands | |
| Inula conyza | Toby Abrehart | Y | Toby Abrehart | Flowering | 12 Plants | G16 | TQ6586 676730 | 20/0 6/20 24 | Calcareous Grasslands | |
| Inula conyza | Toby Abrehart | Y | Toby Abrehart | Flowering | 12 Plants | G16 | TQ6584 176713 | 20/0 6/20 24 | Calcareous Grasslands | |
| Inula conyza | Toby Abrehart | Y | Toby Abrehart | Flowering | 6 plants | G16 | TQ6587 676747 | 20/0 6/20 24 | Calcareous Grasslands | |

| Species name | Recorder name | Certainty | Identified by | Stage | Quantity | Site name | Grid Ref | Date | Habitat | Comment |
|------------------------|------------------|-----------|------------------|-----------|----------------|--------------|------------------|--------------------|---------------------------------|----------------|
| Inula conyza | Toby Abrehart | Y | Toby Abrehart | Flowering | 2 plants | G16 | TQ6587 276741 | 20/0 6/20 24 | Calcareous Grasslands | |
| Inula conyza | Toby Abrehart | Y | Toby Abrehart | Flowering | 7 plants | G16 | TQ6585 176721 | 20/0 6/20 24 | Calcareous Grasslands | |
| Inula conyza | Toby Abrehart | Y | Toby Abrehart | Flowering | 9 plants | G16 | TQ6582 076709 | 20/0 6/20 24 | Calcareous Grasslands | |
| Lathyrus aphaca | Toby Abrehart | Y | Toby Abrehart | Flowering | 2 plants | C4 | TQ6906 580043 | 19/0 6/20 24 | Grasslands | |
| Lepidium latifolium | Toby Abrehart | Y | Toby Abrehart | Flowering | 1 Patch | G11 | TQ6748 077035 | 19/0 6/20 24 | Track side - disturbed soils | |
| Lepidium latifolium | Toby Abrehart | Y | Toby Abrehart | Flowering | 1 Patch | G3 | TQ6689 876211 | 19/0 6/20 24 | Track side - disturbed soils | Rare |
| Lepidium latifolium | Toby Abrehart | Y | Toby Abrehart | Flowering | Many stands | G3 | TQ6676 075940 | 19/0 6/20 24 | Track side - disturbed soils | Stand on slope |
| Lepidium latifolium | Toby Abrehart | Y | Toby Abrehart | Flowering | Many stands | TFM6 | TQ6531 275828 | 20/0 6/20 24 | Track side - disturbed soils | Patch |
| Lotus tenuis | Toby Abrehart | Y | Toby Abrehart | Flowering | 1 Patch | C3 | TQ6897 280509 | 19/0 6/20 24 | Grasslands | Rare |
| Lotus tenuis | Toby Abrehart | Y | Toby Abrehart | Flowering | 1 Patch | C3 | TQ6876 079768 | 19/0 6/20 24 | Grasslands | |
| Lotus tenuis | Toby Abrehart | Y | Toby Abrehart | Flowering | 1 Patch | C3 | TQ6899 480484 | 19/0 6/20 24 | Grasslands | |

| Species name | Recorder name | Certainty | Identified by | Stage | Quantity | Site name | Grid Ref | Date | Habitat | Comment |
|------------------------|------------------|-----------|------------------|-----------|----------|--------------|------------------|--------------------|---------------------------------|---------|
| Lotus tenuis | Toby Abrehart | Y | Toby Abrehart | Flowering | Many | C3 | TQ6894 879846 | 19/0 6/20 24 | Grasslands | Common |
| Lotus tenuis | Toby Abrehart | Y | Toby Abrehart | Flowering | Many | C4 | TQ6920 180128 | 19/0 6/20 24 | Grasslands | Common |
| Lotus tenuis | Toby Abrehart | Y | Toby Abrehart | Flowering | Many | C7 | TQ6853 880713 | 19/0 6/20 24 | Grasslands | Clump |
| Lotus tenuis | Toby Abrehart | Y | Toby Abrehart | Flowering | 1 Patch | G11 | TQ6744 577099 | 19/0 6/20 24 | Grasslands | |
| Lotus tenuis | Toby Abrehart | Y | Toby Abrehart | Flowering | 1 Patch | G11 | TQ6748 077035 | 19/0 6/20 24 | Grasslands | |
| Lotus tenuis | Toby Abrehart | Y | Toby Abrehart | Flowering | 1 Patch | G12 | TQ6641 075799 | 20/0 6/20 24 | Grasslands | Common |
| Lotus tenuis | Toby Abrehart | Y | Toby Abrehart | Flowering | Many | G3 | TQ6751 876712 | 19/0 6/20 24 | Grasslands | Common |
| Lotus tenuis | Toby Abrehart | Y | Toby Abrehart | Flowering | 1 Patch | G3 | TQ6749 776695 | 19/0 6/20 24 | Grasslands | |
| Lotus tenuis | Toby Abrehart | Y | Toby Abrehart | Flowering | 1 Patch | G3 | TQ6741 976560 | 19/0 6/20 24 | Grasslands | |
| Lotus tenuis | Toby Abrehart | Y | Toby Abrehart | Flowering | 1 Patch | H2 | TQ6857 176079 | 19/0 6/20 24 | Grasslands | Rare |
| Medicago polymorpha | Toby Abrehart | Y | Toby Abrehart | Flowering | 1 Patch | C3 | TQ6874 779736 | 19/0 6/20 24 | Track side - disturbed soils | |

| Species name | Recorder name | Certainty | Identified by | Stage | Quantity | Site name | Grid Ref | Date | Habitat | Comment |
|-------------------------|------------------|-----------|------------------|-----------|-----------------|-----------|------------------|--------------------|---------------------------------|-------------------------------|
| Medicago polymorpha | Toby Abrehart | Y | Toby Abrehart | Flowering | 1 Patch | C3 | TQ6876 079768 | 19/0 6/20 24 | Track side - disturbed soils | |
| Medicago polymorpha | Toby Abrehart | Y | Toby Abrehart | Flowering | 1 Patch | C3 | TQ6894 879846 | 19/0 6/20 24 | Track side - disturbed soils | occasional |
| Medicago polymorpha | Toby Abrehart | Y | Toby Abrehart | Flowering | 1 Patch | G3 | TQ6748 076507 | 19/0 6/20 24 | Track side - disturbed soils | |
| Melilotus indica | Toby Abrehart | Y | Toby Abrehart | Flowering | 1 Patch | G3 | TQ6741 776169 | 19/0 6/20 24 | Track side - disturbed soils | Rare |
| Myosotis ramosissima | Toby Abrehart | Y | Toby Abrehart | Flowering | 1 Patch | G16 | TQ6584 076716 | 20/0 6/20 24 | Track side - disturbed soils | |
| Myosotis ramosissima | Toby Abrehart | Y | Toby Abrehart | Flowering | Many patches | G16 | TQ6588 176743 | 20/0 6/20 24 | Track side - disturbed soils | Scattered all through habitat |
| Myosotis ramosissima | Toby Abrehart | Y | Toby Abrehart | Flowering | 1 Plants | | TQ6625 175783 | 20/0 6/20 24 | Track side - disturbed soils | Rare |
| Oenanthe crocata | Toby Abrehart | Y | Toby Abrehart | Flowering | 1 Plants | SW | TQ6709 275519 | 19/0 6/20 24 | Coastal grasslands | |
| Orchis morio | Toby Abrehart | Y | Toby Abrehart | Flowering | 10 plants | SSSI1 | TQ6929 777588 | 19/0 6/20 24 | Coastal grasslands | |
| Orchis morio | Toby Abrehart | Y | Toby Abrehart | Flowering | 30 plants | SSSI1 | TQ6930 477589 | 19/0 6/20 24 | Coastal grasslands | |
| Orchis morio | Toby Abrehart | Y | Toby Abrehart | Flowering | 2 plants | SSSI1 | TQ6930 977603 | 19/0 6/20 24 | Coastal grasslands | |

| Species name | Recorder name | Certainty | Identified by | Stage | Quantity | Site name | Grid Ref | Date | Habitat | Comment |
|---------------------------|------------------|-----------|------------------|-------------------------------------|--------------|--------------|------------------|--------------------|---------------------------------|---------|
| Orchis morio | Toby Abrehart | Y | Toby Abrehart | Flowering | 2 plants | SSSI1 | TQ6931 177612 | 19/0 6/20 24 | Coastal grasslands | |
| Orchis morio | Toby Abrehart | Y | Toby Abrehart | Flowering | 4 plants | SSSI1 | TQ6930 777610 | 19/0 6/20 24 | Coastal grasslands | |
| Orchis morio | Toby Abrehart | Y | Toby Abrehart | Flowering | 5 plants | SSSI1 | TQ6930 177607 | 19/0 6/20 24 | Coastal grasslands | |
| Orchis morio | Toby Abrehart | Y | Toby Abrehart | Flowering | 39 plants | SSSI1 | TQ6930 377602 | 19/0 6/20 24 | Coastal grasslands | |
| Orchis morio | Toby Abrehart | Y | Toby Abrehart | Flowering | 24 plants | SSSI1 | TQ6930 377639 | 19/0 6/20 24 | Coastal grasslands | |
| Orchis morio | Toby Abrehart | Y | Toby Abrehart | Flowering | 1 plant | SSSI1 | TQ6927 077634 | 19/0 6/20 24 | Coastal grasslands | |
| Oxybasis chenopodoides | Toby Abrehart | Y | Toby Abrehart | Start of basal leaves only | 1 patch | G9 | TQ6711 076500 | 19/0 6/20 24 | Track side - disturbed soils | |
| Oxybasis chenopodoides | Toby Abrehart | Y | Toby Abrehart | Start of basal leaves only | 1 patch | | TQ6639 576095 | 20/0 6/20 24 | Track side - disturbed soils | |
| Oxybasis chenopodoides | Toby Abrehart | Y | Toby Abrehart | Start of basal leaves only | 6 patches | | TQ6637 276074 | 20/0 6/20 24 | Track side - disturbed soils | |
| Papaver dubium | Toby Abrehart | Y | Toby Abrehart | Flowering | 1 plant | C3 | TQ6889 780571 | 19/0 6/20 24 | Track side - disturbed soils | |

| Species name | Recorder name | Certainty | Identified by | Stage | Quantity | Site name | Grid Ref | Date | Habitat | Comment |
|----------------------------|------------------|-----------|------------------|------------------|------------------|-----------|------------------|--------------------|---------------------------------|-------------------------------------|
| Paraphalis incurva | Toby Abrehart | Y | Toby Abrehart | Flowering | 1 plant | C1 | TQ6895 179565 | 19/0 6/20 24 | Track side - disturbed soils | |
| Paraphalis incurva | Toby Abrehart | Y | Toby Abrehart | Flowering | 1 plant | C3 | TQ6874 779736 | 19/0 6/20 24 | Track side - disturbed soils | |
| Paraphalis incurva | Toby Abrehart | Y | Toby Abrehart | Flowering | 1 plant | C3 | TQ6894 879846 | 19/0 6/20 24 | Track side - disturbed soils | |
| Paraphalis incurva | Toby Abrehart | Y | Toby Abrehart | Flowering | Many | G3 | TQ6730 176257 | 19/0 6/20 24 | Track side - disturbed soils | Several patches on bare soil |
| Petroselenium segetum | Toby Abrehart | Y | Toby Abrehart | Non flowering | 1 plant | G3 | TQ6738 676488 | 19/0 6/20 24 | Track side - disturbed soils | |
| Phalaris paradoxa | Toby Abrehart | Y | Toby Abrehart | Flowering | 1 large patch | C3 | TQ6860 780274 | 19/0 6/20 24 | Track side - disturbed soils | |
| Phalaris paradoxa | Toby Abrehart | Y | Toby Abrehart | Flowering | 2 large patch | G3 | TQ6752 976246 | 19/0 6/20 24 | Track side - disturbed soils | |
| Poa infirma | Toby Abrehart | Y | Toby Abrehart | Flowering | 1 plant | C3 | TQ6876 479549 | 19/0 6/20 24 | Track side - disturbed soils | In vehicle track |
| Poa infirma | Toby Abrehart | Y | Toby Abrehart | Flowering | 1 plant | J2 | TQ6715 277758 | 19/0 6/20 24 | Track side - disturbed soils | |
| Poa infirma | Toby Abrehart | Y | Toby Abrehart | Flowering | 1 plant | SSSI1 | TQ6925 777475 | 19/0 6/20 24 | Track side - disturbed soils | Common in this section of the track |
| Polypogon monspeliensis | Toby Abrehart | Y | Toby Abrehart | Flowering | 1 patch | C3 | TQ6876 479549 | 19/0 6/20 24 | Track side - disturbed soils | |

| Species name | Recorder name | Certainty | Identified by | Stage | Quantity | Site name | Grid Ref | Date | Habitat | Comment |
|----------------------------|------------------|-----------|------------------|-----------|----------|--------------|------------------|--------------------|---------------------------------|----------------------------|
| Polypogon monspeliensis | Toby Abrehart | Y | Toby Abrehart | Flowering | 1 patch | C3 | TQ6874 779736 | 19/0 6/20 24 | Track side - disturbed soils | |
| Polypogon monspeliensis | Toby Abrehart | Y | Toby Abrehart | Flowering | 1 patch | C3 | TQ6897 280509 | 19/0 6/20 24 | Track side - disturbed soils | Rare |
| Polypogon monspeliensis | Toby Abrehart | Y | Toby Abrehart | Flowering | 1 patch | C7 | TQ6837 180805 | 19/0 6/20 24 | Track side - disturbed soils | |
| Polypogon monspeliensis | Toby Abrehart | Y | Toby Abrehart | Flowering | 1 patch | C7 | TQ6827 680531 | 19/0 6/20 24 | Track side - disturbed soils | |
| Polypogon monspeliensis | Toby Abrehart | Y | Toby Abrehart | Flowering | Many | C7 | TQ6833 680711 | 19/0 6/20 24 | Track side - disturbed soils | 10m x2m patch |
| Polypogon monspeliensis | Toby Abrehart | Y | Toby Abrehart | Flowering | 1 patch | G11 | TQ6744 577099 | 19/0 6/20 24 | Track side - disturbed soils | Large, on bank of coal ash |
| Polypogon monspeliensis | Toby Abrehart | Y | Toby Abrehart | Flowering | 1 patch | G11 | TQ6747 377071 | 19/0 6/20 24 | Track side - disturbed soils | |
| Polypogon monspeliensis | Toby Abrehart | Y | Toby Abrehart | Flowering | 1 patch | G11 | TQ6749 676914 | 19/0 6/20 24 | Track side - disturbed soils | On track edge |
| Polypogon monspeliensis | Toby Abrehart | Y | Toby Abrehart | Flowering | 1 patch | G12 | TQ6661 475553 | 20/0 6/20 24 | Track side - disturbed soils | Rare |
| Polypogon monspeliensis | Toby Abrehart | Y | Toby Abrehart | Flowering | 1 patch | G12 | TQ6656 575743 | 20/0 6/20 24 | Track side - disturbed soils | Rare |
| Polypogon monspeliensis | Toby Abrehart | Y | Toby Abrehart | Flowering | Many | G12 | TQ6659 675571 | 20/0 6/20 24 | Track side - disturbed soils | |

| Species name | Recorder name | Certainty | Identified by | Stage | Quantity | Site name | Grid Ref | Date | Habitat | Comment |
|------------------------------|------------------|-----------|------------------|-----------|----------|--------------|------------------|--------------------|---------------------------------|-----------------------|
| Polypogon monspeliensis | Toby Abrehart | Y | Toby Abrehart | Flowering | Many | G3 | TQ6751 876712 | 19/0 6/20 24 | Track side - disturbed soils | Common |
| Polypogon monspeliensis | Toby Abrehart | Y | Toby Abrehart | Flowering | 1 patch | G3 | TQ6753 876761 | 19/0 6/20 24 | Track side - disturbed soils | |
| Polypogon monspeliensis | Toby Abrehart | Y | Toby Abrehart | Flowering | 1 patch | G3 | TQ6749 776695 | 19/0 6/20 24 | Track side - disturbed soils | Rare |
| Polypogon monspeliensis | Toby Abrehart | Y | Toby Abrehart | Flowering | Many | G3 | TQ6667 475802 | 19/0 6/20 24 | Track side - disturbed soils | Stand |
| Polypogon monspeliensis | Toby Abrehart | Y | Toby Abrehart | Flowering | 1 patch | G9 | TQ6711 076500 | 19/0 6/20 24 | Track side - disturbed soils | Frequent in this area |
| Polypogon monspeliensis | Toby Abrehart | Y | Toby Abrehart | Flowering | 1 patch | J2 | TQ6713 977702 | 19/0 6/20 24 | Track side - disturbed soils | Rare |
| Polypogon monspeliensis | Toby Abrehart | Y | Toby Abrehart | Flowering | 1 patch | J2 | TQ6715 777750 | 19/0 6/20 24 | Track side - disturbed soils | Rare |
| Polypogon monspeliensis | Toby Abrehart | Y | Toby Abrehart | Flowering | Many | | TQ6725 877805 | 20/0 6/20 24 | Track side - disturbed soils | Scattered |
| Polypogon monspeliensis | Toby Abrehart | Y | Toby Abrehart | Flowering | 1 patch | | TQ6625 175783 | 20/0 6/20 24 | Track side - disturbed soils | occasional |
| Potentilla argentea | Toby Abrehart | Y | Toby Abrehart | Flowering | 1 patch | C6 | TQ6823 180561 | 19/0 6/20 24 | Acid grasslands | |
| Pseudognaphal ium luteoalbum | Toby Abrehart | Y | Toby Abrehart | Flowering | 30 | | TQ6625 175783 | 20/0 6/20 24 | Pavement | |

| Species name | Recorder name | Certainty | Identified by | Stage | Quantity | Site name | Grid Ref | Date | Habitat | Comment |
|----------------------------|------------------|-----------|------------------|-----------|----------|--------------|------------------|--------------------|---|------------------------|
| Puccinellia fasciculata | Toby Abrehart | Y | Toby Abrehart | Flowering | 1 patch | G11 | TQ6747 377071 | 19/0 6/20 24 | Coastal developing grasslands, seasonally flooded | On edge of road |
| Puccinellia fasciculata | Toby Abrehart | Y | Toby Abrehart | Flowering | 1 patch | G11 | TQ6744 577099 | 19/0 6/20 24 | Coastal developing grasslands, seasonally flooded | Large |
| Puccinellia fasciculata | Toby Abrehart | Y | Toby Abrehart | Flowering | Many | G3 | TQ6689 876211 | 19/0 6/20 24 | Coastal developing grasslands, seasonally flooded | Frequent in this area |
| Puccinellia fasciculata | Toby Abrehart | Y | Toby Abrehart | Flowering | Many | G3 | TQ6677 875965 | 19/0 6/20 24 | Coastal developing grasslands, seasonally flooded | Small number of stands |
| Puccinellia fasciculata | Toby Abrehart | Y | Toby Abrehart | Flowering | 1 patch | G4 | TQ6699 175707 | 19/0 6/20 24 | Coastal developing grasslands, seasonally flooded | |
| Puccinellia fasciculata | Toby Abrehart | Y | Toby Abrehart | Flowering | 1 patch | H2 | TQ6864 476122 | 19/0 6/20 24 | Coastal developing grasslands, seasonally flooded | On edge of field |
| Puccinellia rupestris | Toby Abrehart | Y | Toby Abrehart | Flowering | Few | G3 | TQ6674 775926 | 19/0 6/20 24 | Coastal developing grasslands, seasonally flooded | |

| Species name | Recorder name | Certainty | Identified by | Stage | Quantity | Site name | Grid Ref | Date | Habitat | Comment |
|--------------------------|------------------|-----------|------------------|-----------|----------|--------------|------------------|--------------------|---|---|
| Puccinellia rupestris | Toby Abrehart | Y | Toby Abrehart | Flowering | few | H2 | TQ6863 576117 | 19/0 6/20 24 | Coastal developing grasslands, seasonally flooded | |
| Puccinellia rupestris | Toby Abrehart | Y | Toby Abrehart | Flowering | few | H2 | TQ6859 176089 | 19/0 6/20 24 | Coastal developing grasslands, seasonally flooded | |
| Ranunculus bulbosa | Toby Abrehart | Y | Toby Abrehart | Flowering | Many | J2 | TQ6695 177579 | 19/0 6/20 24 | Grasslands, seasonally flooded | In abundance, not much else in this field |
| Ranunculus sardous | Toby Abrehart | Y | Toby Abrehart | Flowering | 1 patch | C7 | TQ6837 180805 | 19/0 6/20 24 | Coastal developing grasslands, seasonally flooded | |
| Ranunculus sardous | Toby Abrehart | Y | Toby Abrehart | Flowering | 1 patch | C7 | TQ6832 580752 | 19/0 6/20 24 | Coastal developing grasslands, seasonally flooded | |
| Ranunculus sardous | Toby Abrehart | Y | Toby Abrehart | Flowering | 1 patch | C7 | TQ6840 680809 | 19/0 6/20 24 | Coastal developing grasslands, seasonally flooded | |
| Ranunculus sardous | Toby Abrehart | Y | Toby Abrehart | Flowering | 1 patch | G3 | TQ6741 976560 | 19/0 6/20 24 | Coastal developing grasslands, seasonally flooded | |

| Species name | Recorder name | Certainty | Identified by | Stage | Quantity | Site name | Grid Ref | Date | Habitat | Comment |
|--------------------------------------|------------------|-----------|------------------|-----------|---------------|--------------|------------------|--------------------|---------------------------------|----------------|
| Reseda alba | Toby Abrehart | Y | Toby Abrehart | Flowering | 1 patch | C3 | TQ6860 780274 | 19/0 6/20 24 | Track side - disturbed soils | |
| Rostraria cristata | Toby Abrehart | Y | Toby Abrehart | Flowering | >10 plants | C3 | TQ6894 579842 | 19/0 6/20 24 | Track side - disturbed soils | Small colony |
| Rostraria cristata | Toby Abrehart | Y | Toby Abrehart | Flowering | 1 patch | C4 | TQ6922 580234 | 19/0 6/20 24 | Track side - disturbed soils | |
| Rumex palustris | Toby Abrehart | Y | Toby Abrehart | Flowering | 1 plant | C3 | TQ6864 280763 | 19/0 6/20 24 | In ditch | |
| Rumex palustris | Toby Abrehart | Y | Toby Abrehart | Flowering | 1 plant | TFM8 | TQ6511 576122 | 20/0 6/20 24 | In ditch | In ditch |
| Rumex pulcher | Toby Abrehart | Y | Toby Abrehart | Flowering | 2 plants | G4 | TQ6705 175796 | 19/0 6/20 24 | Track side - disturbed soils | |
| Rumex pulcher | Toby Abrehart | Y | Toby Abrehart | Flowering | 20 plants | G4 | TQ6715 575787 | 19/0 6/20 24 | Track side - disturbed soils | |
| Ruppia maritima | Toby Abrehart | Y | Toby Abrehart | Flowering | 1 patch | E2 | TQ6901 076717 | 19/0 6/20 24 | In ditch | In lagoon edge |
| Sanguisorba minor ssp muricata | Toby Abrehart | Y | Toby Abrehart | Flowering | 1 patch | C7 | TQ6852 680804 | 19/0 6/20 24 | Track side - disturbed soils | |
| Sisymbrium altissimum | Toby Abrehart | Y | Toby Abrehart | Flowering | 1 patch | C3 | TQ6871 680012 | 19/0 6/20 24 | Track side - disturbed soils | |
| Sisymbrium altissimum | Toby Abrehart | Y | Toby Abrehart | Flowering | 1 patch | G3 | TQ6740 076513 | 19/0 6/20 24 | Track side - disturbed soils | |

| Species name | Recorder name | Certainty | Identified by | Stage | Quantity | Site name | Grid Ref | Date | Habitat | Comment |
|---------------------------|------------------|-----------|------------------|-----------|----------|--------------|------------------|--------------------|---|------------|
| Suaeda maritima | Toby Abrehart | Y | Toby Abrehart | Flowering | 1 patch | G9 | TQ6711 076500 | 19/0 6/20 24 | Coastal developing grasslands, seasonally flooded | Occasional |
| Trifolium glomeratum | Toby Abrehart | Y | Toby Abrehart | Flowering | 1 patch | C9 | TQ6732 579807 | 19/0 6/20 24 | Track side - disturbed soils | On path |
| Trifolium micranthum | Toby Abrehart | Y | Toby Abrehart | Flowering | 1 plant | C9 | TQ6732 579807 | 19/0 6/20 24 | Track side - disturbed soils | On path |
| Trifolium resupinatum | Toby Abrehart | Y | Toby Abrehart | Flowering | 1 plant | G13 | TQ6656 575881 | 20/0 6/20 24 | Developing grasslands | |
| Trifolium resupinatum | Toby Abrehart | Y | Toby Abrehart | Flowering | 1 plant | G13 | TQ6658 275885 | 20/0 6/20 24 | Developing grasslands | |
| Trifolium squamosum | Toby Abrehart | Y | Toby Abrehart | Flowering | 1 patch | H2 | TQ6857 176079 | 19/0 6/20 24 | Coastal developing grasslands, seasonally flooded | Occasional |
| Trifolium subterraneum | Toby Abrehart | Y | Toby Abrehart | Flowering | 1 patch | C7 | TQ6827 680531 | 19/0 6/20 24 | Track side - disturbed soils | |
| Verbascum blattaria | Toby Abrehart | Y | Toby Abrehart | Flowering | 4 plants | C6 | TQ6823 580538 | 19/0 6/20 24 | Track side - disturbed soils | |
| Verbascum blattaria | Toby Abrehart | Y | Toby Abrehart | Flowering | 1 plant | J2 | TQ6727 077831 | 19/0 6/20 24 | Track side - disturbed soils | |
| Verbena officinalis | Toby Abrehart | Y | Toby Abrehart | Flowering | 1 plant | C3 | TQ6832 680329 | 19/0 6/20 24 | Track side - disturbed soils | |

| Species name | Recorder name | Certainty | Identified by | Stage | Quantity | Site name | Grid Ref | Date | Habitat | Comment |
|------------------------|------------------|-----------|------------------|-----------|--------------|--------------|------------------|--------------------|---------------------------------|-------------|
| Verbena officinalis | Toby Abrehart | Y | Toby Abrehart | Flowering | 1 plant | J2 | TQ6725 177855 | 19/0 6/20 24 | Track side - disturbed soils | |
| Vicia bithynica | Toby Abrehart | Y | Toby Abrehart | Flowering | 1 plant | C3 | TQ6871 680012 | 19/0 6/20 24 | Developing grasslands | |
| Vicia parviflora | Toby Abrehart | Y | Toby Abrehart | Flowering | 1 plant | C3 | TQ6893 779907 | 19/0 6/20 24 | Developing grasslands | |
| Vicia villosa | Toby Abrehart | Y | Toby Abrehart | Flowering | Many | C3 | TQ6896 779976 | 19/0 6/20 24 | Developing grasslands | Common |
| Vicia villosa | Toby Abrehart | Y | Toby Abrehart | Flowering | 1 patch | C3 | TQ6897 280509 | 19/0 6/20 24 | Developing grasslands | Rare |
| Vicia villosa | Toby Abrehart | Y | Toby Abrehart | Flowering | Many | C4 | TQ6901 779992 | 19/0 6/20 24 | Developing grasslands | Large patch |
| Vicia villosa | Toby Abrehart | Y | Toby Abrehart | Flowering | 6 patches | C4 | TQ6921 280272 | 19/0 6/20 24 | Developing grasslands | |
| Vicia villosa | Toby Abrehart | Y | Toby Abrehart | Flowering | Many | C4 | TQ6920 180128 | 19/0 6/20 24 | Developing grasslands | Common |
| Vicia villosa | Toby Abrehart | Y | Toby Abrehart | Flowering | 1 patch | C7 | TQ6856 280875 | 19/0 6/20 24 | Developing grasslands | |
| Vicia villosa | Toby Abrehart | Y | Toby Abrehart | Flowering | 1 patch | G12 | TQ6661 475553 | 20/0 6/20 24 | Developing grasslands | Rare |
| Vicia villosa | Toby Abrehart | Y | Toby Abrehart | Flowering | Many | G12 | TQ6650 775767 | 20/0 6/20 24 | Developing grasslands | Common |

| Species name | Recorder name | Certainty | Identified by | Stage | Quantity | Site name | Grid Ref | Date | Habitat | Comment |
|---------------------------|------------------|-----------|------------------|-----------|-----------------|--------------|------------------|--------------------|---|---------------------------|
| Vicia villosa | Toby Abrehart | Y | Toby Abrehart | Flowering | 1 patch | G3 | TQ6741 976560 | 19/0 6/20 24 | Developing grasslands | |
| Vicia villosa | Toby Abrehart | Y | Toby Abrehart | Flowering | Many patches | G3 | TQ6753 076709 | 19/0 6/20 24 | Developing grasslands | On bank, abundant |
| Vicia villosa | Toby Abrehart | Y | Toby Abrehart | Flowering | 1 Patch | J2 | TQ6713 777699 | 19/0 6/20 24 | Developing grasslands | In skip |
| X Agropogon littoralis | Toby Abrehart | Y | Toby Abrehart | Flowering | 1 plant | C3 | TQ6889 780571 | 19/0 6/20 24 | Coastal developing grasslands, seasonally flooded | |
| X Agropogon littoralis | Toby Abrehart | Y | Toby Abrehart | Flowering | 2 plants | C3 | TQ6880 880710 | 19/0 6/20 24 | Coastal developing grasslands, seasonally flooded | |
| X Agropogon littoralis | Toby Abrehart | Y | Toby Abrehart | Flowering | 1 plant | C4 | TQ6906 580036 | 19/0 6/20 24 | Coastal developing grasslands, seasonally flooded | |
| X Agropogon littoralis | Toby Abrehart | Y | Toby Abrehart | Flowering | 4 plants | G12 | TQ6660 775612 | 20/0 6/20 24 | Coastal developing grasslands, seasonally flooded | |
| X Agropogon littoralis | Toby Abrehart | Y | Toby Abrehart | Flowering | 30 plants | G12 | TQ6661 975600 | 20/0 6/20 24 | Coastal developing grasslands, seasonally flooded | Plants smaller than usual |

| Species name | Recorder name | Certainty | Identified by | Stage | Quantity | Site name | Grid Ref | Date | Habitat | Comment |
|---------------------------|------------------|-----------|------------------|-----------|----------|--------------|------------------|--------------------|---|---------|
| X Agropogon littoralis | Toby Abrehart | Y | Toby Abrehart | Flowering | 1 plant | G12 | TQ6659 675571 | 20/0 6/20 24 | Coastal developing grasslands, seasonally flooded | Rare |
| X Agropogon littoralis | Toby Abrehart | Y | Toby Abrehart | Flowering | 1 plant | G13 | TQ6660 475810 | 20/0 6/20 24 | Coastal developing grasslands, seasonally flooded | |
| X Agropogon littoralis | Toby Abrehart | Y | Toby Abrehart | Flowering | 1 plant | G14 | TQ6653 576283 | 20/0 6/20 24 | Coastal developing grasslands, seasonally flooded | |
| X Agropogon littoralis | Toby Abrehart | Y | Toby Abrehart | Flowering | 1 plant | G3 | TQ6752 576328 | 19/0 6/20 24 | Coastal developing grasslands, seasonally flooded | |
| X Agropogon littoralis | Toby Abrehart | Y | Toby Abrehart | Flowering | 1 plant | G3 | TQ6751 976104 | 19/0 6/20 24 | Coastal developing grasslands, seasonally flooded | |
| X Agropogon littoralis | Toby Abrehart | Y | Toby Abrehart | Flowering | 1 plant | G3 | TQ6725 275796 | 19/0 6/20 24 | Coastal developing grasslands, seasonally flooded | |
| X Agropogon littoralis | Toby Abrehart | Y | Toby Abrehart | Flowering | 2 plants | G3 | TQ6716 675727 | 19/0 6/20 24 | Coastal developing grasslands, seasonally flooded | |

| Species name | Recorder name | Certainty | Identified by | Stage | Quantity | Site name | Grid Ref | Date | Habitat | Comment |
|---------------------------|------------------|-----------|------------------|-----------|----------------|--------------|------------------|--------------------|---|-------------------|
| X Agropogon littoralis | Toby Abrehart | Y | Toby Abrehart | Flowering | 1 plant | G3 | TQ6728 075872 | 19/0 6/20 24 | Coastal developing grasslands, seasonally flooded | |
| X Agropogon littoralis | Toby Abrehart | Y | Toby Abrehart | Flowering | 1 plant | G3 | TQ6716 375722 | 19/0 6/20 24 | Coastal developing grasslands, seasonally flooded | |
| X Agropogon littoralis | Toby Abrehart | Y | Toby Abrehart | Flowering | 2 plants | G3 | TQ6692 976251 | 19/0 6/20 24 | Coastal developing grasslands, seasonally flooded | |
| X Agropogon littoralis | Toby Abrehart | Y | Toby Abrehart | Flowering | 1 plant | G3 | TQ6703 876192 | 19/0 6/20 24 | Coastal developing grasslands, seasonally flooded | |
| X Agropogon littoralis | Toby Abrehart | Y | Toby Abrehart | Flowering | 1 plant | G4 | TQ6694 575666 | 19/0 6/20 24 | Coastal developing grasslands, seasonally flooded | |
| X Agropogon littoralis | Toby Abrehart | Y | Toby Abrehart | Flowering | 1 plant | | TQ6727 977816 | 20/0 6/20 24 | Coastal developing grasslands, seasonally flooded | |
| Zannichellia palustris | Toby Abrehart | Y | Toby Abrehart | Flowering | Many stands | G13 | TQ6650 475825 | 20/0 6/20 24 | In ditch | Abundant in ditch |

| Species name | Recorder | Certainty | Identified | Stage | Quantity | Site | Grid | Date | Habitat | Comment |
|--------------|----------|-----------|------------|-----------|----------|------|--------|------|----------|---------|
| | name | | by | | | name | Ref | | | |
| Zannichellia | Toby | Υ | Toby | Flowering | Many | G3 | TQ6746 | 19/0 | In ditch | |
| palustris | Abrehart | | Abrehart | | stands | | 776762 | 6/20 | | |
| • | | | | | | | | 24 | | |

