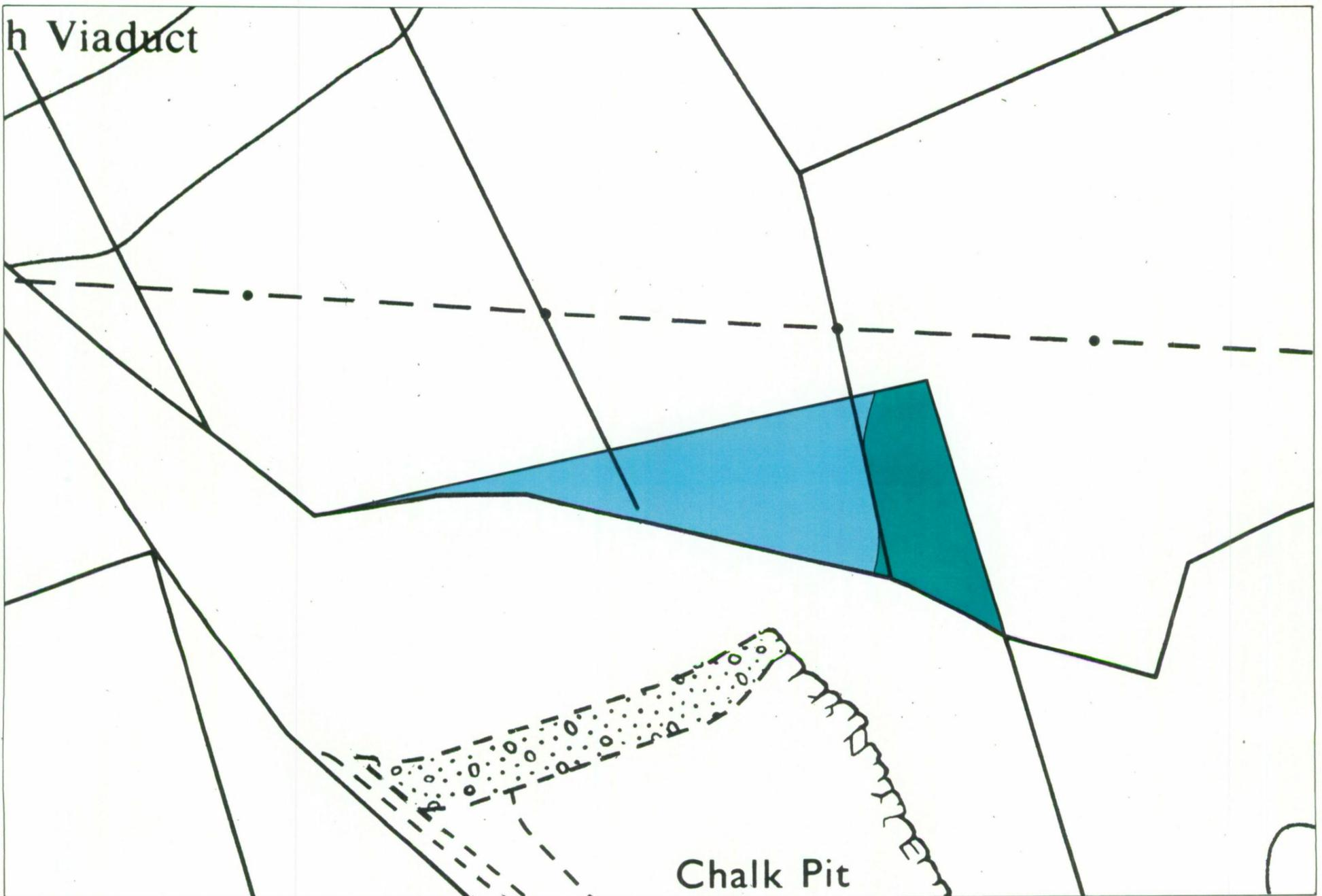


h Viaduct



DISPIT, WILLERBY, HULL

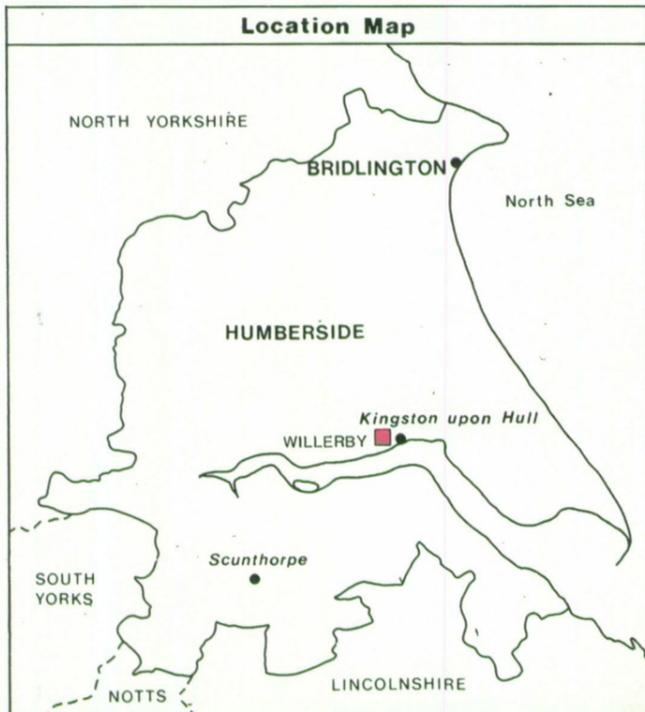
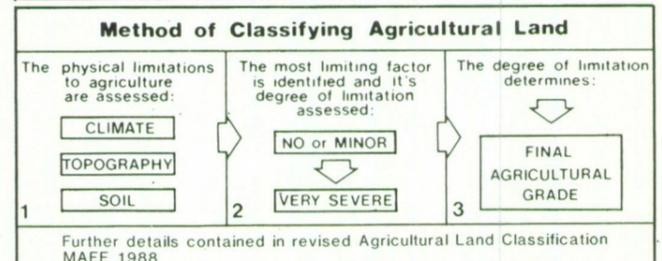
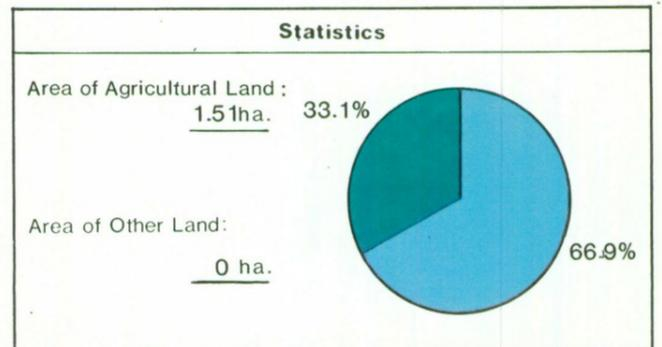
Agricultural Land Classification

Proposed Extension to Chalk Quarry

SCALE - 1:2,500



Agricultural Land			
Agricultural Grades		Agricultural Land Quality	Area within the site (ha.)
Grade 1		Excellent	Nil
Grade 2		Very Good	1.01
Grade 3		Good	0.5
		Moderate	Nil
Grade 4		Poor	Nil
Grade 5		Very Poor	Nil



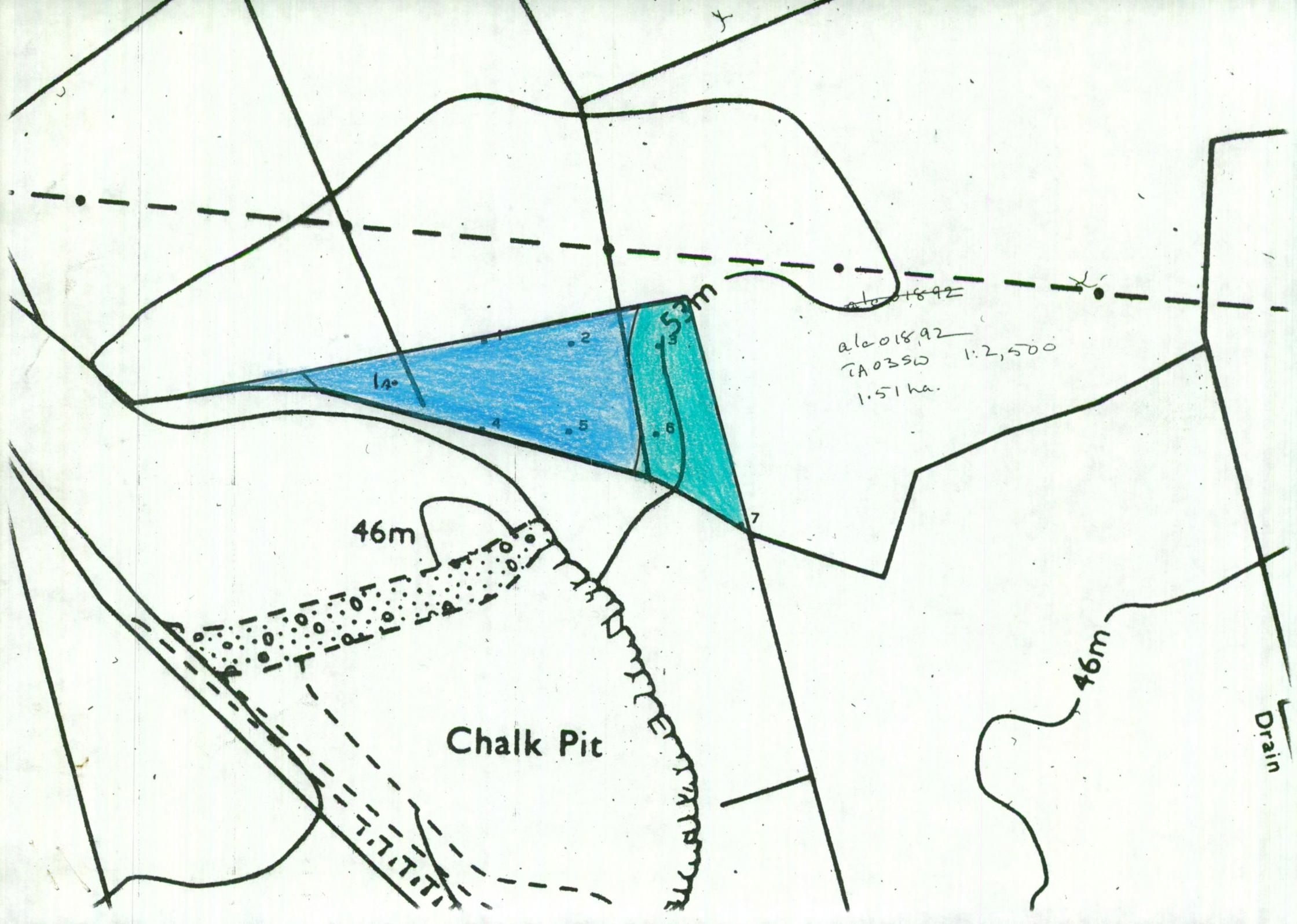
Land in Other Categories		Area within the site (ha.)
Urban <i>Including housing, industry, commerce, derelict land, sports facilities, transport.</i>		Nil
Non-agricultural <i>Including golf courses, parks, sports fields, allotments, airfields.</i>		Nil
Woodland <i>Farm woodland</i>		Nil
<i>Commercial woodland</i>		Nil
Agricultural buildings <i>Including glasshouses</i>		Nil
Open water		Nil
Land not surveyed		Nil



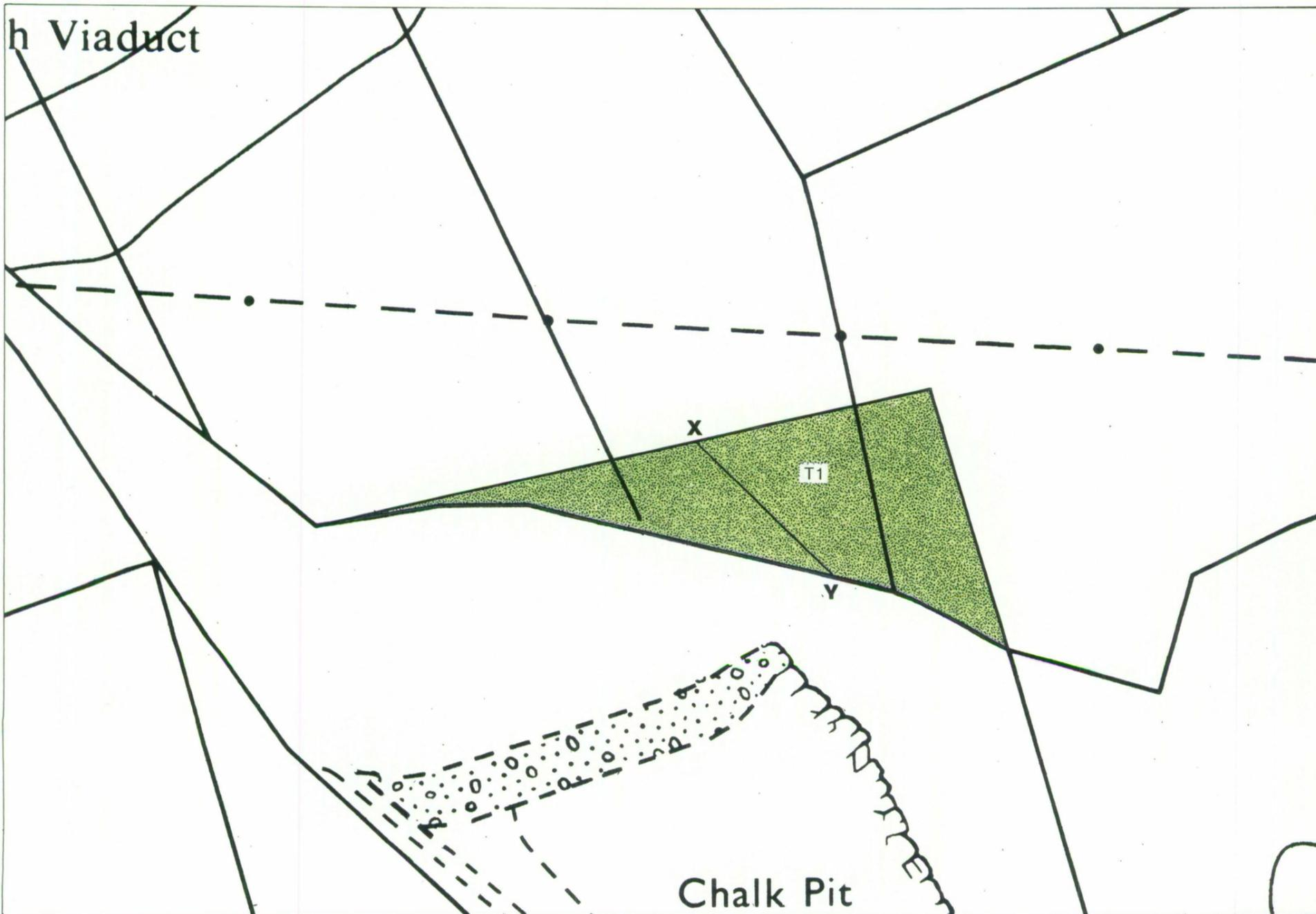
Ministry of Agriculture,
Fisheries and Food.

Information compiled by Resource Planning Team, ADAS Statutory Group, Leeds
Map produced by Resource Planning Cartographic Unit, Project Number 18/92
Ordnance Survey maps reproduced with the permission of the Controller, H.M.S.O.
© Crown Copyright Reserved 1992

SOURCE MAPS
1:10,000
TA03SW



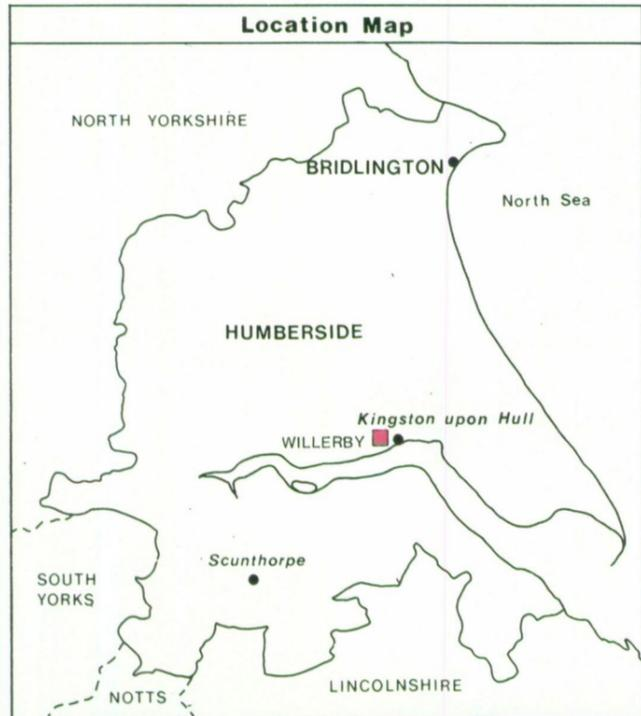
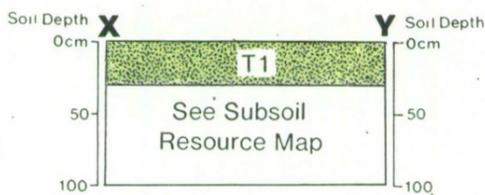
h Viaduct



DISPIT, WILLERBY, HULL

Proposed Extension to Chalk Quarry

SCALE - 1:2,500



Unit	Soil Texture	Soil Thickness(cm.)			Area (ha.)	Volume ^{*1} (000m ³)
		Min.	Mean	Max.		
T1	Light/ Medium	25	30	30	1.51	4.53

*1 Volume at mean unit thickness.

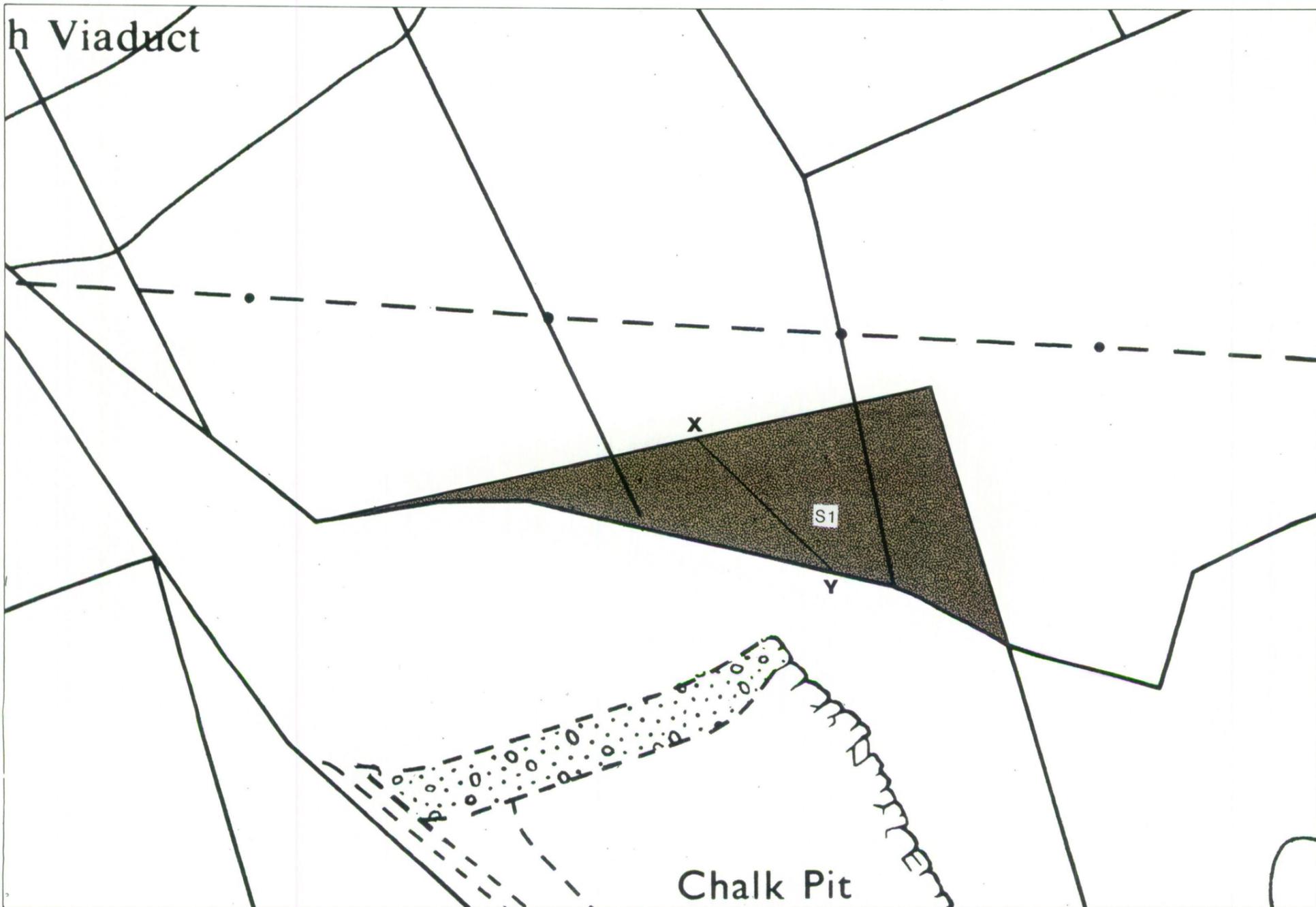


Ministry of Agriculture,
Fisheries and Food.

Information compiled by Resource Planning Team,
ADAS Statutory Group, Leeds
Map produced by Resource Planning Cartographic Unit
Project Number 18 /92
Ordnance Survey maps reproduced with the
permission of the Controller, H.M.S.O
© Crown Copyright Reserved 1992

SOURCE MAPS
1:10,000
TA03SW


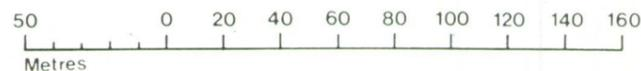
h Viaduct



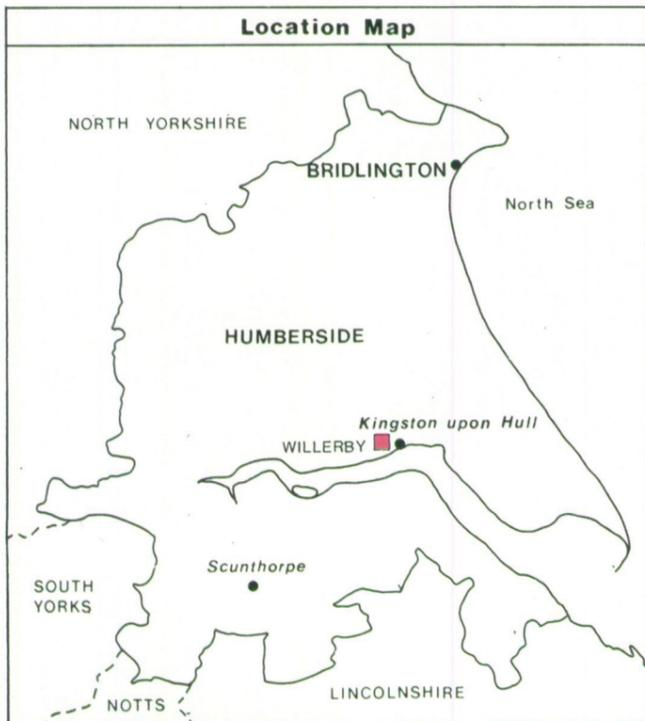
DISPIT, WILLERBY, HULL

Proposed Extension to Chalk Quarry

SCALE - 1:2,500



Location Map



Unit	Soil Texture	Mean Soil Thickness(cm)	Area (ha)	Volume (000m ³)
S1	Medium/Heavy*	70	1.51	10.57

*localised patches of lighter material also occur



Ministry of Agriculture,
Fisheries and Food.

Information compiled by Resource Planning Team,
ADAS Statutory Group, Leeds
Map produced by Resource Planning Cartographic Unit
Project Number 18/92
Ordnance Survey maps reproduced with the
permission of the Controller, H.M.S.O.
© Crown Copyright Reserved 1992

SOURCE MAPS

1:10,000

TA03SW